Gladstone Caring Communities

Data Book February 2013

A review and analysis of the community surrounding the Caring Communities site located at Gladstone Elementary in Kansas City, Mo.





Introduction

About Caring Communities

Caring Communities was developed by the Local Investment Commission (LINC) to fulfill the role once played by the courthouse square: a place where the community gathers together, shares ideas, and holds neighborhood events. The growth of Caring Communities reflects increasing national interest in creating "community schools."

The LINC Caring Communities effort, which began in 1992, has grown to 80 sites in seven school districts in Kansas City and Jackson County, MO. LINC's school district partners include Kansas City, Independence, Fort Osage, North Kansas City, Hickman Mills, Grandview and Center. Other partners include charter schools, local government, state agencies, and community organizations.

What is a Community School?

A community school is both a place and a set of partnerships between the school and other community stakeholders which leads to improved student learning, stronger families and healthier communities. Community schools are open to everyone—all day, including evenings and weekends. Communitybased organizations or public institutions often work as lead agencies in community schools, helping to mobilize community assets and support students success.

Coalition for Community Schools www.communityschools.org

About This Book

The Gladstone Caring Communities Data Book is intended to provide useful information for decisionmakers of the Gladstone community — parents, neighbors, site council members, staff and the general public. We hope the facts, figures and resources contained in this book will help these decision-makers to better understand their neighborhoods and identify needs and opportunities for better coordination of services. We hope this book will help build on the success of Caring Communities and help it thrive in the future.

To request additional copies of this book, or to suggest improvements for future editions of this book, contact the Gladstone Caring Communities Site Coordinator. The book is also available to download for free at **www.kclinc.org/gladstone**



Gladstone Caring Communities Established 1999

Roosevelt Dickerson, Site Coordinator 335 N. Elmwood Ave., Kansas City, MO 64123 (816) 418-3950 rdickerson@kclinc.org

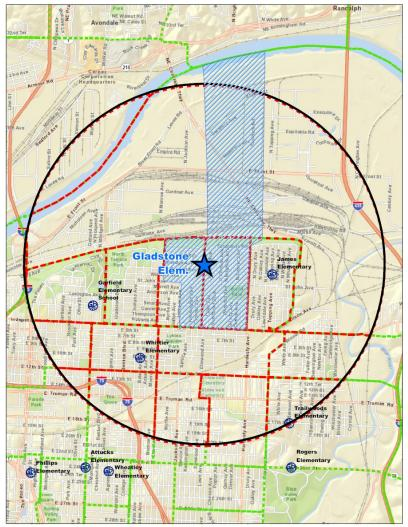
Community Analysis Zone (CAZ)

The Community Analysis Zone (CAZ) for the Gladstone community was established using Gladstone Elementary School as a reference point and includes the area within a two-mile radius of the school (the black circle in the map at right).

The CAZ overlaps the school boundaries (blue shaded area) and allows for analysis of data about residents, neighborhoods and services within the community served by the Caring Communities site.

For the purpose of this book the boundaries of the Gladstone CAZ and the "Gladstone community" are the same, and the terms "CAZ" and "community" are used interchangeably.

Data for the site book was obtained from a number of resources including but not limited to the City of Kansas City, Mo.; U.S. Census Bureau; Jackson County, Mo.; Missouri Department of Elementary and



Secondary Education; Missouri Department of Health and Senior Services; United Way of Greater Kansas City; Missouri Department of Social Services; University of Missouri-Kansas City Center for Economic Information; and University of Michigan National Poverty Center.

Community data was analyzed by census tract within the CAZ (red boundaries). Census tracts are small, relatively permanent statistical subdivisions of a county delineated by local participants as part of the U.S. Census Bureau's Participant Statistical Areas Program. The U.S. Census Bureau delineated census tracts in situations where no local participant existed or where local or tribal governments declined to participate. Census tracts generally have between 1,500 and 8,000 people, with an optimum size of 4,000 people. (Source: U.S. Census Bureau).

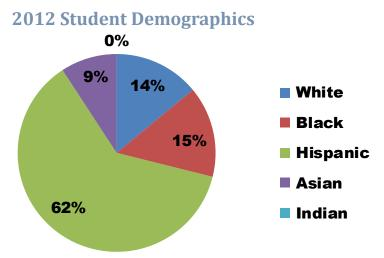
Education

Gladstone Elementary

Total 2012 Enrollment: 530

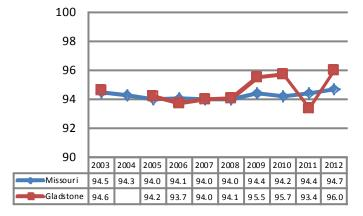
Ms. Dana Carter, Principal

335 N. Elmwood, Kansas City, MO 64123 (816) 418-3950 dcarter@kcpublicschools.org

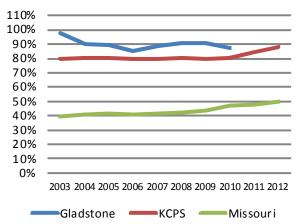


Source: Missouri Department of Elementary and Secondary Education

2012 Student Attendance Rate



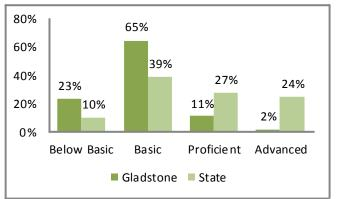
Free/Reduced Lunch



Source: Missouri Department of Elementary and Secondary Education

2012 Missouri Assessment Program (MAP)

5th Grade Science

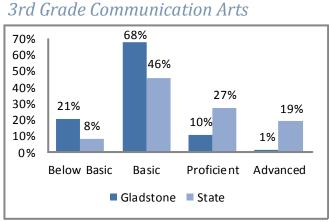


Source: Missouri Department of Elementary and Secondary Education

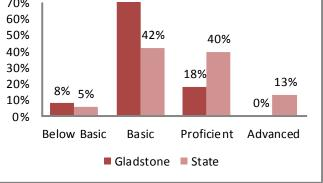
Source: Missouri Department of Secondary and Elementary Education

Education

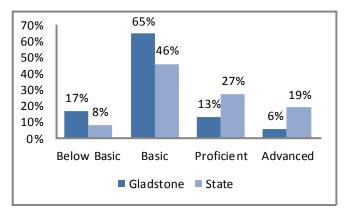
2012 Missouri Assessment Program (MAP), continued



70%

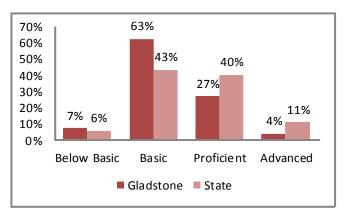


4th Grade Communication Arts

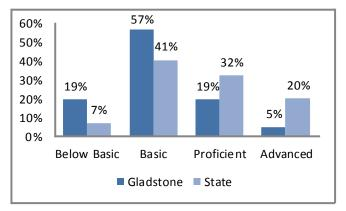


4th Grade Mathematics

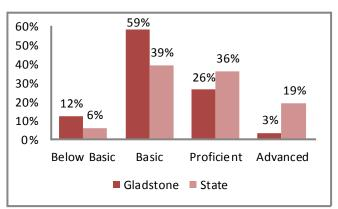
3rd Grade Mathematics



5th Grade Communication Arts

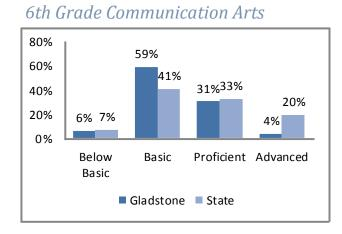


5th Grade Mathematics

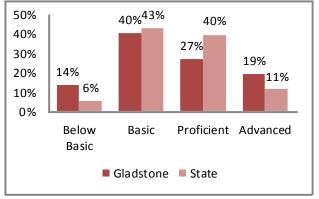


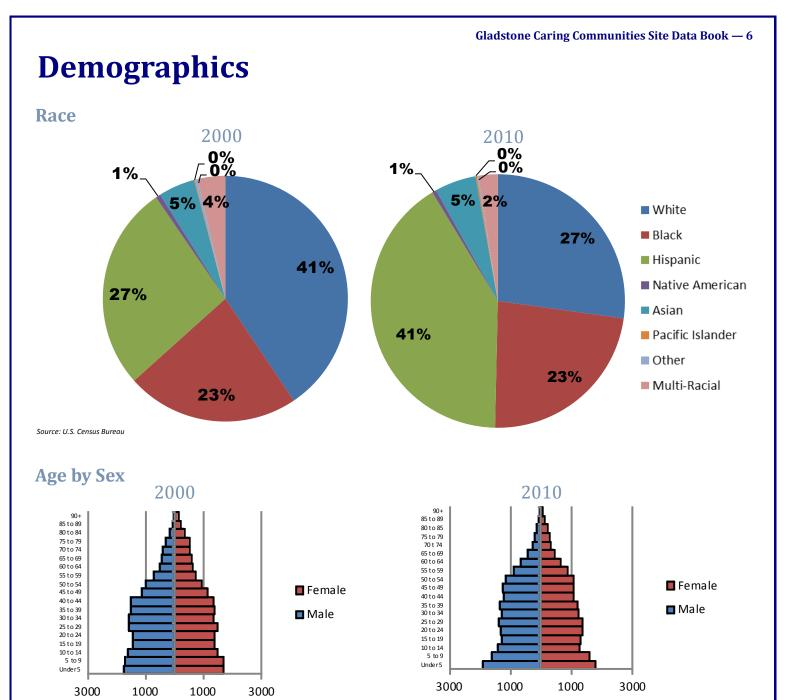
Education

2012 Missouri Assessment Program (MAP), continued



6th Grade Mathematics





Source: U.S. Census Bureau

Family Type with Related Children

	2000	2010	% Change
Total Population	37,845	35,271	-7%
Total Families	8,427	7,509	-11%
Married Families	4,638	3,879	-16%
With Children Under Age 18	2,623	2,328	-11%
Single Father Families	1003	1064	6%
With Children Under Age 18	562	629	12%
Female Single Parent Families	2,786	2,566	-8%
With Children Under Age 18	2,106	1,857	-12%

Source: U.S. Census Bureau

Economy

	Gladstone	Jackson
Median Income	\$26,007	\$46,252
Unemployment Rate	15.1%	8.8%

Source: U.S. Census

Poverty

	Gladstone	Jackson County
2000	28.3%	11.9%
2010	37.0%	15.7%

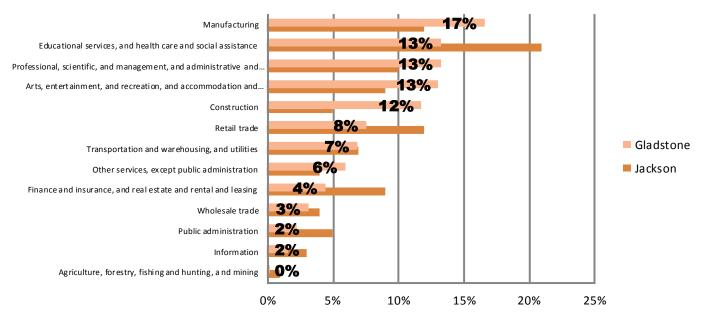
2010 Poverty Thresholds, Selected Family Types			
Single Individual	Under 65	\$	11,344
Single Individual	65 years and Older	\$	10,458
	One Child	\$	15,030
Single Parent	Two Children	\$	17,568
	No Children	\$	14,602
	One Child	\$	17,552
Two Adults	Two Children	Ş	22,113
	Three Children	\$	26,023

U.S. Census Bureau, 2010 ACS 5 Year Estimates

Note: The United States determines the official poverty rate using poverty thresholds that are issued each year by the Census Bureau. The thresholds represent the annual amount of cash income minimally required to support families of various sizes. A family is counted as poor if its pretax money income is below its poverty threshold. Money income does not include noncash benefits such as public housing, Medicaid, employer-provided health insurance and food stamps.

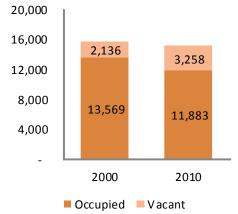
Source: National Poverty Center

Employment by Industry



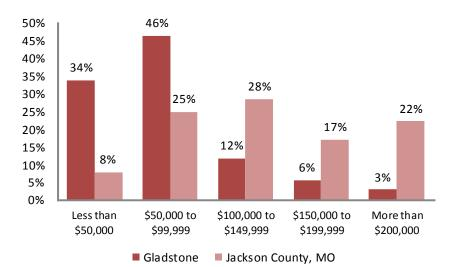
Housing

Vacant Houses



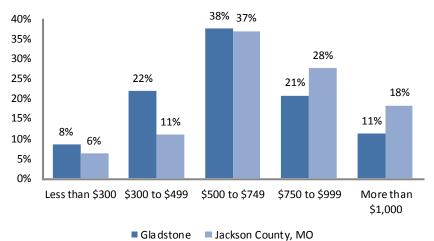
Source: U.S. Census, 2000, 2010

Home Values



Source: U.S. Census, 2010 ACS 5 Year Estimates

Gross Rent



Gladstone

Vacancy Rate

	2000	2010
Gladstone	13.6%	21.5%
Jackson County	7.6%	12.0%

Source: U.S. Census, 2000, 2010

Housing Characteristics	2000 to 2010 Change
Housing Units	-4%
Tenure Owner Renter	-24% -4%
Units Moved into Previous Five Years	-33%
Age of Housing Stock	2010 Percent
Less than 5 Years	0%
Less than 10 Years	1%
Less than 20 Years	4%
Less than 30 Years	7%
Less than 40 Years	13%
More than 50 Years	87%

Source: U.S. Census, 2010 ACS 5 Year Estimates

Source: U.S. Census, 2010 ACS 5 Year Estimates

Parks

		Acres
BUDD PARK	St. John Ave. & Brighton Ave.	26.39
HARMONY PARK	E. 10th St. & Agnes Ave.	1.40
HEIM PARK	Chestnut Trfwy. & Martin Ave.	4.17
INDEPENDENCE PLAZA	Independence Boulevard & Park Ave.	1.73
INDIAN MOUND	Gladstone Boulevard & Belmont Boulevard	11.73
KESSLER, GEORGE E., PARK	The Paseo to Belmont Boulevard, North Bluffs	303.51
LYKINS, DR. JOHNSTONE, SQUARE	E. 8th St. & Myrtle Ave.	4.95
MAPLE PARK	Maple Boulevard & Lexington Ave.	15.52
NICHOLSON BALL DIAMOND	3601 E. Nicholson Ave	2.00b
PROSPECT PLAZA PARK	E. 12th St. & Prospect Ave.	7.20
RIVERFRONT PARK	Riverfront Road & N. Monroe Ave.	955.45
SHEFFIELD PARK	E. 12th St. & Winchester Ave.	11.24
THE CONCOURSE	Benton Boulevard & St. John Ave.	6.36
THE GROVE	Benton Boulevard & Truman Road	11.33
VAN BRUNT PARK	Van Brunt Boulevard & E. 16th St.	13.2

Source: Kansas City Dept. of Parks and Recreation

Homeless Shelter

CITY UNION MISSION - FAMILY & YOUTH CENTER	1310 Wabash Avenue	Kansas City	MO
Source: United Way of Greater Kansas City			

Source: United Way of Greater Kansas City

Thrift Store

	HABITAT FOR HUMANITY RESTORE - KANSAS CITY	4701 Deramus	Kansas City	MO
--	--	--------------	-------------	----

Source: United Way of Greater Kansas City

Soup Kitchens

CALVARY TEMPLE - HELPING HANDS	5612 St. John	Kansas City	MO
LUTHERAN CHURCH OF OUR REDEEMER	711 Benton Blvd.	Kansas City	MO
MICAH MINISTRY-INDEPENDENCE BLVD. CHRISTIAN CHURCH	606 Gladstone Boulevard	Kansas City	MO
NORTHEAST HOPE	5001 Independence Ave	Kansas City	MO
SALVATION ARMY - BLUE VALLEY	6618 E. Truman Road	Kansas City	MO

Source: United Way of Greater Kansas City

Nursing Home

GLENNON PLACE NURSING CENTER 128 NORTH HARDESTY KANSAS CITY MO

Source: Missouri Department of Health and Senior Services

Food Pantries

2901 Benton Plaza	Kansas City	MO
6435 Truman Road	Kansas City	MO
5612 St. John	Kansas City	MO
1310 Wabash Ave.	Kansas City	MO
520 Garfield	Kansas City	MO
1925 Hardesty Avenue	Kansas City	MO
309 Benton Blvd.	Kansas City	MO
811 Benton Blvd.	Kansas City	MO
522 S. Jackson Avenue	Kansas City	MO
711 Benton Blvd.	Kansas City	MO
301 S. Van Brunt Blvd.	Kansas City	MO
3013 E. 9th Street	Kansas City	MO
6618 E. Truman Road	Kansas City	MO
2008 E 12th St.	Kansas City	MO
	6435 Truman Road 5612 St. John 1310 Wabash Ave. 520 Garfield 1925 Hardesty Avenue 309 Benton Blvd. 811 Benton Blvd. 522 S. Jackson Avenue 711 Benton Blvd. 301 S. Van Brunt Blvd. 3013 E. 9th Street 6618 E. Truman Road	6435 Truman RoadKansas City5612 St. JohnKansas City1310 Wabash Ave.Kansas City520 GarfieldKansas City1925 Hardesty AvenueKansas City309 Benton Blvd.Kansas City811 Benton Blvd.Kansas City522 S. Jackson AvenueKansas City711 Benton Blvd.Kansas City301 S. Van Brunt Blvd.Kansas City3013 E. 9th StreetKansas City6618 E. Truman RoadKansas City

Source: United Way of Greater Kansas City

Health Centers

Samuel U. Rodgers Health Center - Main Site	825 Euclid	Kansas City	MO
Samuel U. Rodgers McCoy Elementary School Dental Clinic	1524 White	Kansas City	MO
Samuel U. Rodgers Health Center - East	2100 E 9th St	Kansas City	MO

Source: Missouri Dept. of Health and Senior Services

Churches

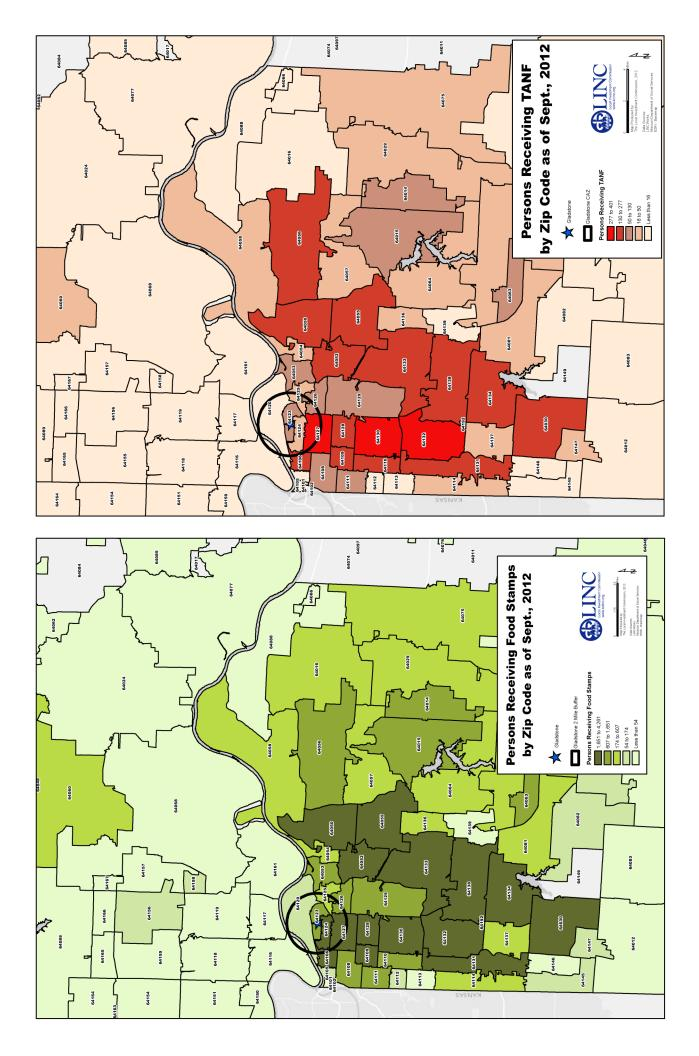
723 Olive St	Kansas City	MO
1911 Hardesty Ave	Kansas City	MO
2901 Benton Plz	Kansas City	MO
3414 E 12th St	Kansas City	MO
2216 E. 13th St.	Kansas City	MO
2216 E 13th St	Kansas City	MO
141 N Lawndale Ave	Kansas City	MO
4300 E 18th St	Kansas City	MO
2216 E 13th St	Kansas City	MO
4233 Independence Ave	Kansas City	MO
4925 Saint John Ave	Kansas City	MO
5612 Saint John Ave	Kansas City	MO
5607 Saint John Ave	Kansas City	MO
6044 E Truman Rd	Kansas City	MO
541 Elmwood Ave	Kansas City	MO
5001 Independence Ave	Kansas City	MO
5225 E 12th St	Kansas City	MO
4300 Independence Ave	Kansas City	MO
1310 Wabash Ave	Kansas City	MO
436 Norton Ave.	Kansas City	MO
5302 E Van Brunt Dr	Kansas City	MO
5800 Peery Ave	Kansas City	MO
217 S Benton Blvd	Kansas City	MO
920 Olive St	Kansas City	МО
2600 E 9th St	Kansas City	MO
1400 Kensington Ave	Kansas City	МО
1215 Benton Blvd	Kansas City	MO
3601 E 19th St	Kansas City	МО
1410 White Ave.	Kansas City	МО
701 Prospect Ave	Kansas City	МО
1514 Kansas Ave.	Kansas City	МО
1300 Askew Ave	Kansas City	МО
4300 Independence Ave.	Kansas City	МО
801 Benton Blvd.	Kansas City	МО
2310 E 10th St	Kansas City	МО
5106 Saint John Ave	Kansas City	MO
522 Jackson Ave	Kansas City	MO
606 Gladstone Ave	Kansas City	MO
4505 Saint John Ave	Kansas City	MO
1208 Belmont Ave	Kansas City	MO
500 Chelsea Ave	Kansas City	MO
Soo Cheisea / We		
6400 E Truman Rd	, Kansas City	МО
	1911 Hardesty Ave 2901 Benton Plz 3414 E 12th St 2216 E 13th St. 2216 E 13th St 141 N Lawndale Ave 4300 E 18th St 2216 E 13th St 4300 E 18th St 2216 E 13th St 4233 Independence Ave 4925 Saint John Ave 5607 Saint John Ave 5607 Saint John Ave 5001 Independence Ave 5225 E 12th St 4300 Independence Ave 1310 Wabash Ave 436 Norton Ave. 5302 E Van Brunt Dr 5800 Peery Ave 217 S Benton Blvd 920 Olive St 2600 E 9th St 1400 Kensington Ave 1215 Benton Blvd 3601 E 19th St 1410 White Ave. 701 Prospect Ave 1514 Kansas Ave. 1300 Askew Ave 4300 Independence Ave. 801 Benton Blvd. 2310 E 10th St 5106 Saint John Ave 522 Jackson Ave 606 Gladstone Ave 4505 Saint John Ave 1208 Belmont Ave	1911 Hardesty AveKansas City2901 Benton PlzKansas City3414 E 12th StKansas City2216 E. 13th St.Kansas City2216 E 13th StKansas City4300 E 18th StKansas City2216 E 13th StKansas City4300 E 18th StKansas City2216 E 13th StKansas City4233 Independence AveKansas City5612 Saint John AveKansas City5607 Saint John AveKansas City5001 Independence AveKansas City5302 E Van Brunt DrKansas City5302 E Van Brunt DrKansas City5800 Peery AveKansas City217 S Benton BlvdKansas City2600 E 9th StKansas City1410 White Ave.Kansas City1514 Kansas Ave.Kansas City1514 Kansas Ave.Kansas City1300 Askew AveKansas City1300 Independence AveKansas City1300 Askew AveKansas City1300 Independence AveKansas City1310 Wabash AveKansas City1410 White Ave.Kansas City1215 Benton BlvdKansas City1300 Askew AveKansas City1300 Askew AveKansas City1300 Askew AveKansas City1300 Askew AveKansas City1300 Independence Ave.Kansas City1300

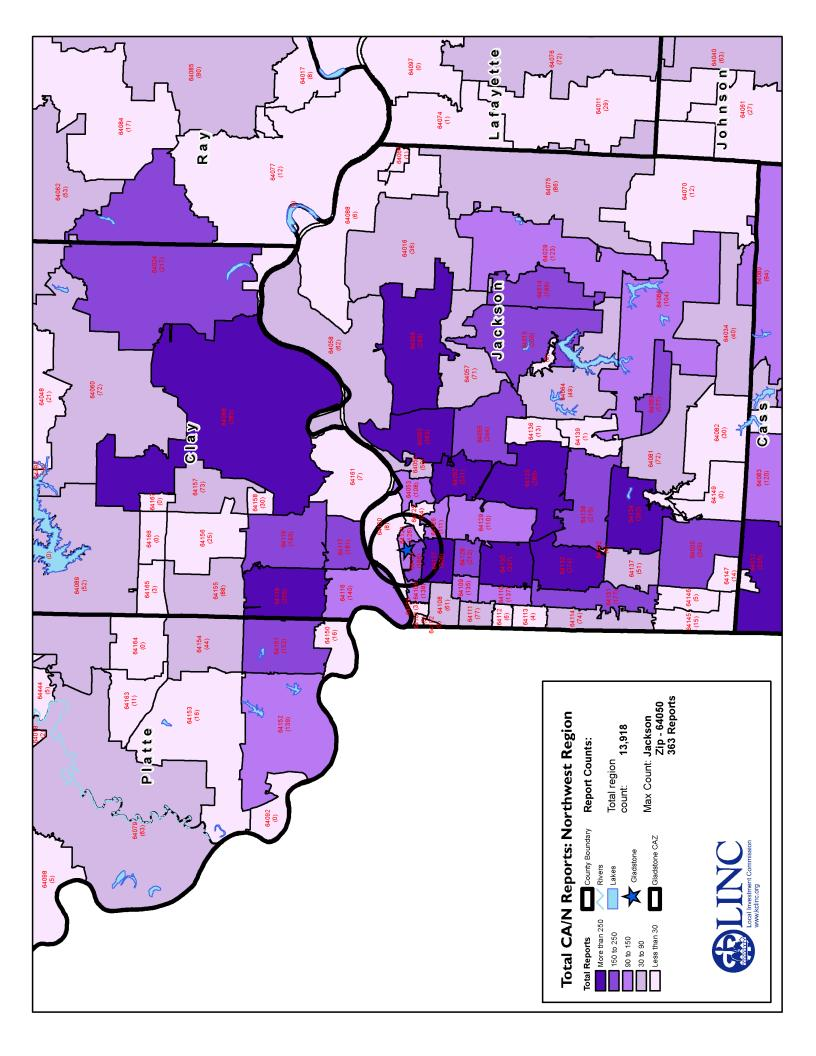
Source: Yellow Pages

Churches (continued)

905 Olive St	Kansas City	MO
200 N Bales Ave	Kansas City	MO
1925 Hardesty Ave	Kansas City	MO
2637 E 9th St	Kansas City	MO
1231 Garfield Ave	Kansas City	MO
1215 White Ave	Kansas City	MO
6001 Gladstone Blvd.	Kansas City	MO
1833 Askew Ave	Kansas City	MO
301 Van Brunt Blvd	Kansas City	MO
1029 Bennington Ave	Kansas City	MO
711 Benton Blvd	Kansas City	MO
3820 E Truman Rd	Kansas City	MO
6301 E 7th St	Kansas City	MO
6001 Gladstone Blvd	Kansas City	MO
3013 E 9th St	Kansas City	MO
6618 E Truman Rd	Kansas City	MO
5700 Winner Rd	Kansas City	MO
1501 Topping Ave	Kansas City	MO
2611 E 11th St	Kansas City	MO
318 Benton Blvd	Kansas City	MO
517 Kensington Ave	Kansas City	MO
1029 Bennington Ave	Kansas City	MO
1101 Euclid Ave	Kansas City	MO
1101 Euclid Ave	Kansas City	MO
133 Van Brunt Blvd	Kansas City	MO
217 S. Benton Blvd.	Kansas City	MO
1401 Topping Ave	Kansas City	MO
3301 E 12th St	Kansas City	MO
1903 Hardesty Ave	Kansas City	MO
428 Oakley Ave	Kansas City	MO
6002 Anderson Ave	Kansas City	MO
	200 N Bales Ave 1925 Hardesty Ave 2637 E 9th St 1231 Garfield Ave 1215 White Ave 6001 Gladstone Blvd. 1833 Askew Ave 301 Van Brunt Blvd 1029 Bennington Ave 711 Benton Blvd 3820 E Truman Rd 6301 E 7th St 6001 Gladstone Blvd 3013 E 9th St 6618 E Truman Rd 5700 Winner Rd 1501 Topping Ave 2611 E 11th St 318 Benton Blvd 517 Kensington Ave 1101 Euclid Ave 1101 Euclid Ave 1101 Euclid Ave 1101 Euclid Ave 133 Van Brunt Blvd 217 S. Benton Blvd. 1401 Topping Ave 3301 E 12th St	200 N Bales AveKansas City1925 Hardesty AveKansas City2637 E 9th StKansas City1231 Garfield AveKansas City1215 White AveKansas City6001 Gladstone Blvd.Kansas City1833 Askew AveKansas City301 Van Brunt BlvdKansas City1029 Bennington AveKansas City3820 E Truman RdKansas City6001 Gladstone BlvdKansas City3820 E Truman RdKansas City6001 Gladstone BlvdKansas City6001 Gladstone BlvdKansas City6001 Gladstone BlvdKansas City6001 Gladstone BlvdKansas City5700 Winner RdKansas City5700 Winner RdKansas City1501 Topping AveKansas City318 Benton BlvdKansas City1029 Bennington AveKansas City1101 Euclid AveKansas City1101 Euclid AveKansas City133 Van Brunt BlvdKansas City133 On Brunt BlvdKansas City1401 Topping AveKansas City1401 Topping AveKansas City1401 Topping AveKansas City1403 Hardesty AveKansas City1428 Oakley AveKansas City

Source: Yellow Pages





This page intentionally left blank.



This page intentionally left blank.



Data Resources

City of Kansas City, Mo. Jackson County, Mo. Kansas City Free Health Clinic Kansas City Parks and Recreation Department Kansas City Public Schools Mid-America Regional Council Missouri Department of Elementary and Secondary Education **Missouri Department of Social Services** Missouri Department of Health and Human Services United States Census Bureau United States Department of Housing and Urban Development United States Department of Labor United Way of Greater Kansas City University of Missouri-Kansas City Center for Economic Information University of Michigan National Poverty Center

Site Data Book developed By: Local Investment Commission (LINC) 2013

All maps, photographs, and tables were developed and/or are property of LINC, unless otherwise noted, and must be cited for external use.

> For more information on LINC, please visit: www.kclinc.org