Maplewood Caring Communities

Data Book September 2012

A review and analysis of the community surrounding the Caring Communities site located at Maplewood Elementary School in Kansas City, MO





Introduction

About Caring Communities

Caring Communities was developed by the Local Investment Commission (LINC) to fulfill the role once played by the courthouse square: a place where the community gathers together, shares ideas, and holds neighborhood events. The growth of Caring Communities reflects increasing national interest in creating "community schools."

The LINC Caring Communities effort, which began in 1992, has grown to more than 80 sites in seven school districts in Kansas City and Jackson County, MO. LINC's school district partners include Kansas City, Independence, Fort Osage, North Kansas City, Hickman Mills, Grandview and Center. Other partners include charter schools, local government, state agencies, and community organizations.

What is a Community School?

A community school is both a place and a set of partnerships between the school and other community stakeholders which leads to improved student learning, stronger families and healthier communities. Community schools are open to everyone—all day, including evenings and weekends. Communitybased organizations or public institutions often work as lead agencies in community schools, helping to mobilize community assets and support students success.

Coalition for Community Schools www.communityschools.org

About This Book

The Maplewood Caring Communities Data Book is intended to provide useful information for decision-makers of the Maplewood community — parents, neighbors, site council members, staff and the general public. We hope the facts, figures and resources contained in this book will help these decision-makers to better understand their neighborhoods and identify needs and opportunities for better coordination of services. We hope this book will help build on the success of Caring Communities and help it thrive in the future.

To request additional copies of this book, or to suggest improvements for future editions of this book, contact the Maplewood Caring Communities Site Coordinator. The book is also available to download for free at **www.kclinc.org/maplewood**



Maplewood Caring Communities Established 2010

Adrian Wilson, Site Coordinator 6400 NE 52nd St., Kansas City, MO 64119 (816) 413-4800 awilson@kclinc.org

Community Analysis Zone (CAZ)

The Community Analysis Zone (CAZ) for the Maplewood community was established using Maplewood Elementary School as a reference point and includes the area within a two-mile radius of the school (the black circle in the map at right).

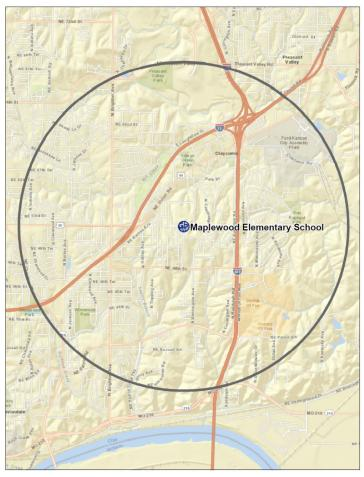
The CAZ delimits an area that overlaps, but is not identical to, the Maplewood school boundaries. The CAZ allows for analysis of data about residents, neighborhoods and services that, while not necessarily located within the official school boundaries, nevertheless pertains directly to the community served by the Caring Communities site.

For the purpose of this book the boundaries of the Maplewood CAZ and the "Maplewood community" are the same, and the terms "CAZ" and "community" are used interchangeably.

Data for the site book was obtained from a number of resources including but not limited to the City of

Kansas City, Mo.; U.S. Census Bureau; Clay County, Mo.; Missouri Department of Elementary and Secondary Education; Missouri Department of Health and Senior Services; United Way of Greater Kansas City; Missouri Department of Social Services; University of Missouri-Kansas City Center for Economic Information; and University of Michigan National Poverty Center.

Community data was analyzed by census tract within the CAZ. Census tracts are small, relatively permanent statistical subdivisions of a county delineated by local participants as part of the U.S. Census Bureau's Participant Statistical Areas Program. The U.S. Census Bureau delineated census tracts in situations where no local participant existed or where local or tribal governments declined to participate. Census tracts generally have between 1,500 and 8,000 people, with an optimum size of 4,000 people. (Source: U.S. Census Bureau).

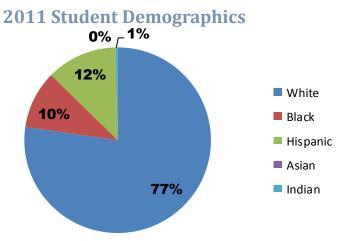


Education

Maplewood Elementary

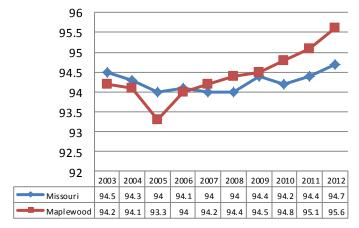
Ms. Julie Badders, Principal

6400 NE 52nd St., Kansas City, MO 64119 (816) 413-4800 www.nkcschools.org

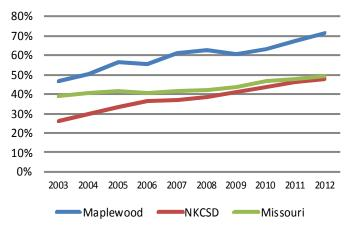


Source: Missouri Department of Elementary and Secondary Education

2012 Student Attendance Rate

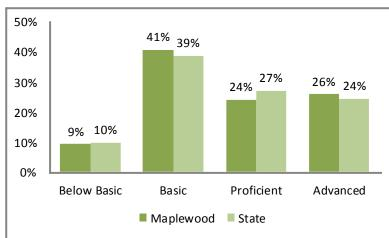


Free/Reduced Lunch



Source: Missouri Department of Elementary and Secondary Education

2012 Missouri Assessment Program (MAP)



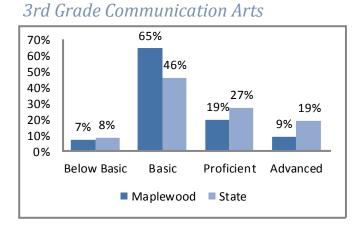
5th Grade Science

Source: Missouri Department of Secondary an d Elementary Education

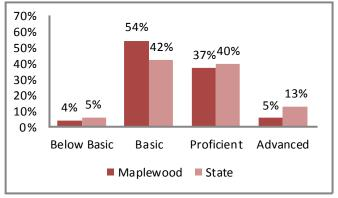
Source: Missouri Department of Elementary and Secondary Education

Education

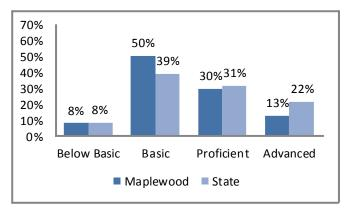
2012 Missouri Assessment Program (MAP), continued



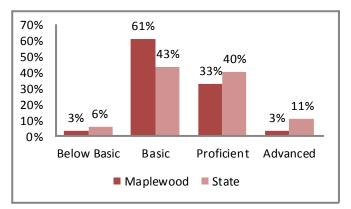
3rd Grade Mathematics



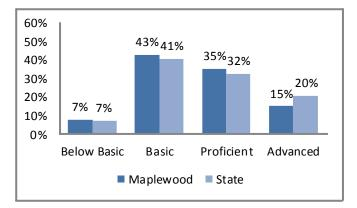
4th Grade Communication Arts



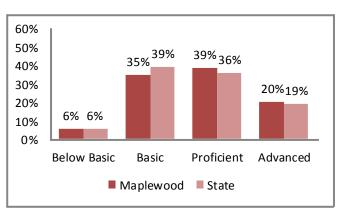
4th Grade Mathematics



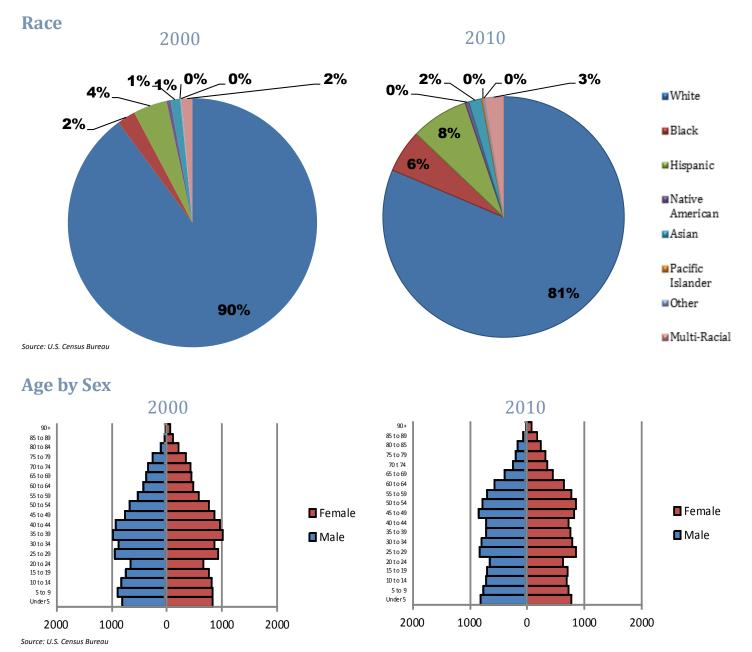
5th Grade Communication Arts



5th Grade Mathematics



Demographics



Family Type with Related Children

	2000	2010	% Change
Total Population	23,050	17,877	-22%
Total Families	6,362	5,781	-9%
Married Families	6,187	4,109	-34%
With Children Under Age 18	2,831	1,793	-37%
Single Father Families	440	503	14%
With Children Under Age 18	275	313	14%
Female Single Parent Families	1,205	1,169	-3%
With Children Under Age 18	812	749	-8%

Source: U.S. Census Bureau

Economy

	Maplewood	Clay County
Median Income	\$56,228	\$58,560
Unemployment Rate	9.4%	3.5%

Poverty

	Maplewood Clay County	
2000	6.2%	5.5%
2010	9.4%	7.8%

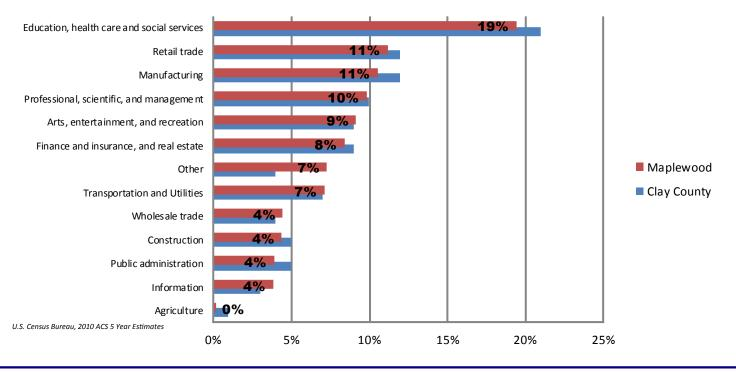
2010 Poverty Thresholds, Selected Family Types				
Single Individual	Under 65	\$	11,344	
	65 years and Older	Ş	10,458	
Single Parent	One Child	\$	15,030	
	Two Children	\$	17,568	
	No Children	\$	14,602	
Two Adults	One Child	\$	17,552	
	Two Children	Ş	22,113	
	Three Children	Ş	26,023	

U.S. Census Bureau, 2010 ACS 5 Year Estimates

Note: The United States determines the official poverty rate using poverty thresholds that are issued each year by the Census Bureau. The thresholds represent the annual amount of cash income minimally required to support families of various sizes. A family is counted as poor if its pretax money income is below its poverty threshold. Money income does not include noncash benefits such as public housing, Medicaid, employer-provided health insurance and food stamps.

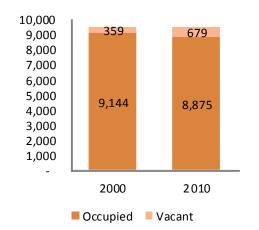
Source: National Poverty Center

Employment by Industry



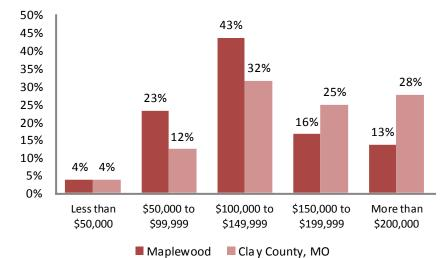
Housing

Vacant Houses



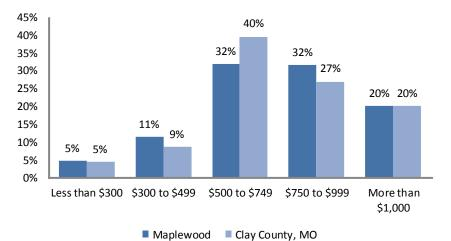
Source: U.S. Census, 2000, 2010

Home Values



Source: U.S. Census, 2010 ACS 5 Year Estimates

Gross Rent



Vacancy Rate

	2000	2010
Maplewood	3.8%	7.1%
Clay County	4.8%	7.1%

Source: U.S. Census, 2000, 2010

Housing Characteristics	2000 to 2010 Change	
Housing Units	1%	
Tenure Owner Renter	-8% 11%	
Units Moved into Previous Five Years	-25%	
Age of Housing Stock	2010 Percent	
Less than 5 Years	3%	
Less than 10 Years	10%	
Less than 20 Years	22%	
Less than 30 Years	33%	
Less than 40 Years	48%	
More than 50 Years	52%	

Source: U.S. Census, 2010 ACS 5 Year Estimates

Source: U.S. Census, 2010 ACS 5 Year Estimates

Community Resources

Parks

		Acres
Big Shoal Greenway	NE 56th St., from N. Antioch to Tornton's Mill Creek	103.08
Brookhill Park	NE 58th St. and N. Jackson Ave.	13.86
Chaumiere Woods	NE 43rd St. and N. Indiana Ave.	15.4
Chouteau Greenway	NE 38th St. to NE 43rd St.	38.71
Chouteau Park	NE 42nd St.a nd Chouteau Trfwy	7.38
Hidden Valley Park	NE Russell Rd. and N. Bennington Ave.	193.2
Lakewood Greenway	I 35 to Penguin Park	63.55
Penguin Park	NE Vivion Rd. and N. Norton Ave.	3.42
San Rafael Park	NE 53rd St. and San Rafael Dr.	26.17
Winnwood Park	NE 44th St. and N. Cypress Ave.	18.95

Source: Kansas City, MO Dept. of Parks and Recreation

Food Pantries

SAINT GABRIEL ARCHANGEL CATHOLIC CHURCH	4737 N. Cleveland
WINNWOOD BAPTIST CHURCH	4513 N. Jackson Avenue

Source: United Way of Greater Kansas City

Community Resources

Churches

Beth Haven Church	4810 N Elmwood Ave	Kansas City	MO	64119
Bethany Baptist Chapel	5740 NE Vivion Rd	Kansas City	MO	64119
Bethel United Church Of Christ	4900 NE Parvin Rd	Kansas City	МО	64117
Christ Temple North	6101 N Topping Ave	Kansas City	MO	64119
Church Of Christ Of Claycomo	232 E US Highway 69	Kansas City	MO	64119
Church Of God Of Prophecy	4907 N Brighton Ave	Kansas City	MO	64119
Church Of Jesus Christ Of Lds	5600 N Jackson Dr	Kansas City	MO	64119
Church Of The Good Shepherd	4947 NE Chouteau Dr	Kansas City	MO	64119
Claycomo Baptist Church	312 E Longfellow St	Kansas City	MO	64119
Claycomo Church Of Christ	157 N Emerson St	Kansas City	MO	64119
Cornerstone Wesleyan Church	6609 N Brighton Ave	Kansas City	MO	64119
Eagle Heights Baptist Church	5600 N. Brighton Ave.	Kansas City	MO	64119
Faith Academy	4300 N Corrington Ave	Kansas City	MO	64117
Gracemor Christian Church	5600 NE San Rafael Dr	Kansas City	МО	64119
Harvest Church-Leadership Camp	4300 N. Corrington Ave.	Kansas City	MO	64117
Jesus Name Pentecostal Church	5225 N Brighton Pl	Kansas City	MO	64119
Mc Murry United Methodist Chr	25 Eugene Field Rd	Kansas City	MO	64119
Metro Church Of Kansas City	4735 N Brighton Ave	Kansas City	MO	64117
Minneville Assembly Of God	6929 NE 49th St	Kansas City	MO	64119
Moment Of Truth Bible Church	310 S Randolph Rd	Kansas City	MO	64119
North Plains Baptist Church	307 E Us Highway 69	Kansas City	MO	64119
Northland Christian Church	6120 NE 48th St	Kansas City	MO	64119
Sherwood Bible Church	4900 N Norton Ave	Kansas City	MO	64119
St Gabriel's Church	4737 N Cleveland Ave	Kansas City	MO	64117
St Luke Presbyterian Church	4301 NE Vivion Rd	Kansas City	MO	64119
St Raphael's Church	5401 N Sycamore Ave	Kansas City	MO	64119
Tower View Baptist Church	7301 NE 50th St	Kansas City	MO	64119
Trinity Christian Ctr Assembly	5005 N Brighton Ave	Kansas City	MO	64119
Winnwood Baptist Church	4513 N Jackson Ave	Kansas City	МО	64117
Winnwood United Methodist Chr	4406 NE 45th Ter	Kansas City	MO	64117

Source: Kansas City Yellowpages

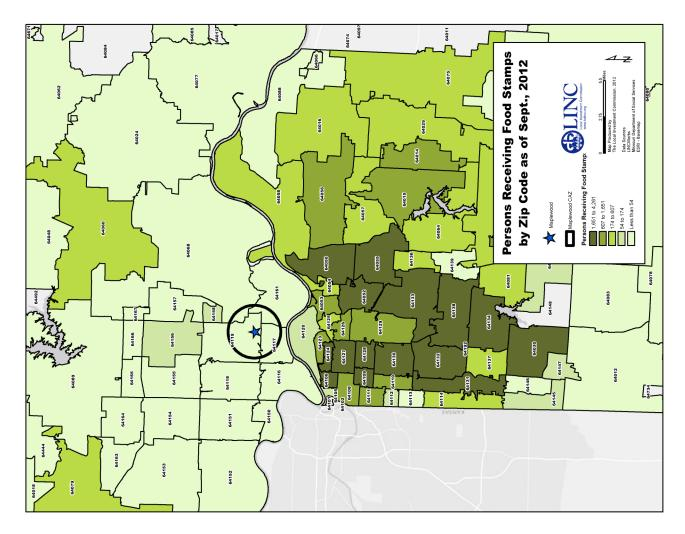
Community Resources

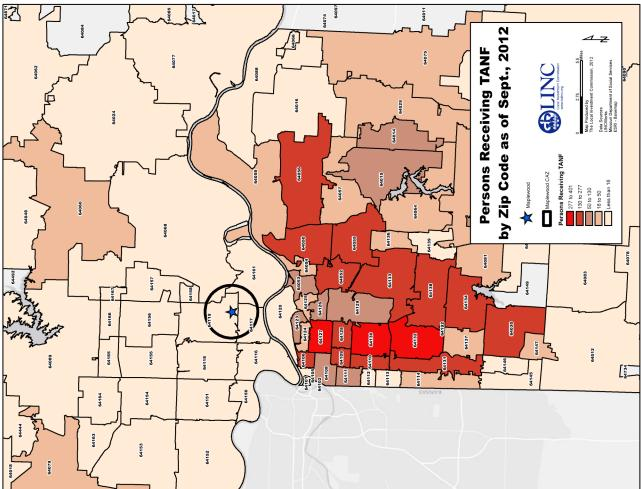
Health Care Facility

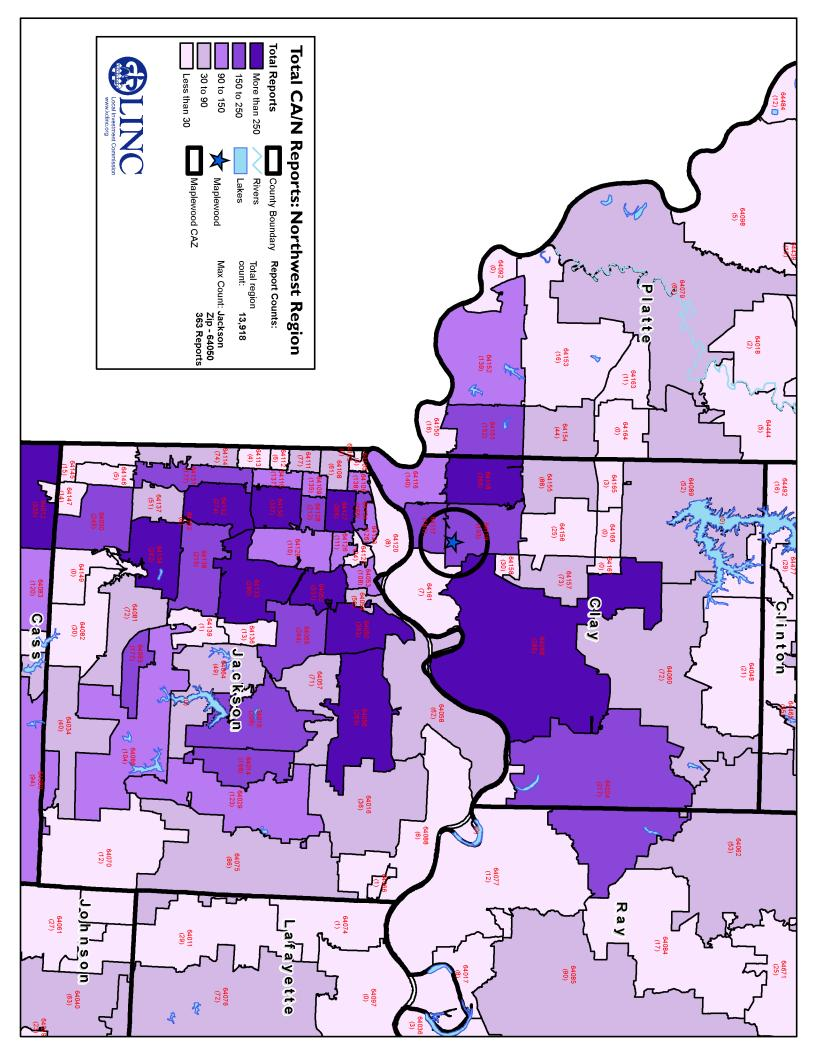
Tri-County Mental Health Services

5844 NE Russell Rd., Kansas City, MO

Source: Missouri Department of Health and Senior Services







Data Resources

City of Kansas City, Mo.

Clay County, Mo.

Kansas City, Mo. Department of Parks and Recreation

Kansas City Free Health Clinic

Kansas City Police and Fire Department

Mid-America Regional Council

Missouri Department of Elementary and Secondary Education

Missouri Department of Social Services

Missouri Department of Health and Human Services

North Kansas City Public School District

United States Census Bureau

United States Department of Housing and Urban Development

United States Department of Labor

United Way of Greater Kansas City

University of Missouri-Kansas City Center for Economic Information

University of Michigan National Poverty Center

Site Book developed By: Local Investment Commission (LINC) 2012

All maps, photographs, and tables were developed and/or are property of LINC, unless otherwise noted, and must be cited for external use.

For more information on LINC, please visit: www.kclinc.org