Satchel Paige Caring Communities

Data Book March 2013

A review and analysis of the community surrounding the Caring Communities site located at Satchel Paige Elementary in Kansas City, Mo.





Introduction

About Caring Communities

Caring Communities was developed by the Local Investment Commission (LINC) to fulfill the role once played by the courthouse square: a place where the community gathers together, shares ideas, and holds neighborhood events. The growth of Caring Communities reflects increasing national interest in creating "community schools."

The LINC Caring Communities effort, which began in 1992, has grown to 80 sites in seven school districts in Kansas City and Jackson County, MO. LINC's school district partners include Kansas City, Independence, Fort Osage, North Kansas City, Hickman Mills, Grandview and Center. Other partners include charter schools, local government, state agencies, and community organizations.

What is a Community School?

A community school is both a place and a set of partnerships between the school and other community stakeholders which leads to improved student learning, stronger families and healthier communities. Community schools are open to everyone—all day, including evenings and weekends. Community-based organizations or public institutions often work as lead agencies in community schools, helping to mobilize community assets and support students success.

Coalition for Community Schools www.communityschools.org

About This Book

The Paige Caring Communities Data Book is intended to provide useful information for decision-makers of the Paige community — parents, neighbors, site council members, staff and the general public. We hope the facts, figures and resources contained in this book will help these decision-makers to better understand their neighborhoods and identify needs and opportunities for better coordination of services. We hope this book will help build on the success of Caring Communities and help it thrive in the future.

To request additional copies of this book, or to suggest improvements for future editions of this book, contact the Paige Caring Communities Site Coordinator. The book is also available to download for free at www.kclinc.org/paige



Paige Elementary Established 1998

Jason Ervin, Site Coordinator 3301 E. 75th St. (816) 418-5050 jervin@kclinc.org

Community Analysis Zone (CAZ)

The Community Analysis Zone (CAZ) for the Paige community was established using Satchel Paige Elementary as a reference point and includes the area within a two-mile radius of the school (the black circle in the map at right).

The CAZ allows overlaps the school boundaries (blue shaded area) and allows for analysis of data about residents, neighborhoods and services within the community served by the Caring Communities site.

For the purpose of this book the boundaries of the Paige CAZ and the "Paige community" are the same, and the terms "CAZ" and "community" are used interchangeably.

Data for the site book was obtained from a number of resources including but not limited to the City of Kansas City, Mo.; U.S. Census Bureau; Jackson County, Mo.; Missouri Department of Elementary and Secondary Education;

Missouri Department of Health and Senior Services; United Way of Greater Kansas City; Missouri Department of Social Services; University of Missouri-Kansas City Center for Economic Information; and University of Michigan National Poverty Center.

Community data was analyzed by census tract (red boundaries) within the CAZ. Census tracts are small, relatively permanent statistical subdivisions of a county delineated by local participants as part of the U.S. Census Bureau's Participant Statistical Areas Program. The U.S. Census Bureau delineated census tracts in situations where no local participant existed or where local or tribal governments declined to participate. Census tracts generally have between 1,500 and 8,000 people, with an optimum size of 4,000 people. (Source: U.S. Census Bureau).

Education

Paige Elementary

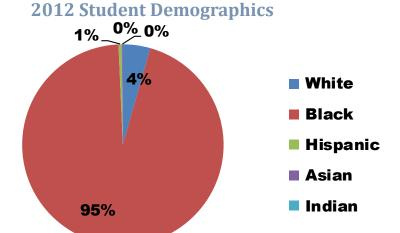
Total 2012 Enrollment: 436

Ms. April Flowers, Principal

3301 E. 75th St., Kansas City, MO 64132

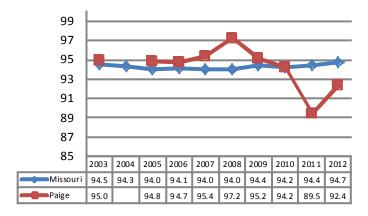
(816) 418-5050

aflowers@kcpublicschools.org



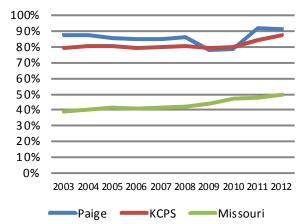
Source: Missouri Department of Elementary and Secondary Education

2012 Student Attendance Rate



Source: Missouri Department of Elementary and Secondary Education

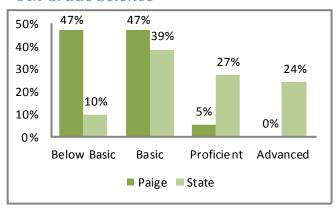
Free/Reduced Lunch



Source: Missouri Department of Secondary and Elementary Education

2012 Missouri Assessment Program (MAP)

5th Grade Science

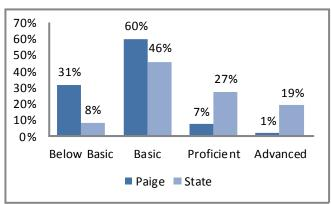


Source: Missouri Department of Elementary and Secondary Education

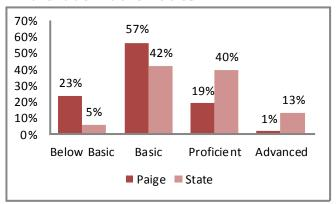
Education

2012 Missouri Assessment Program (MAP), continued

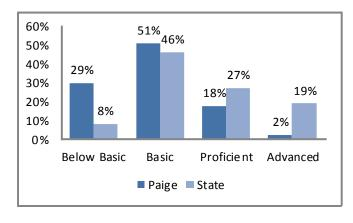
3rd Grade Communication Arts



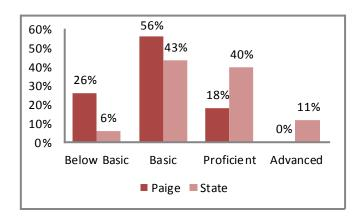
3rd Grade Mathematics



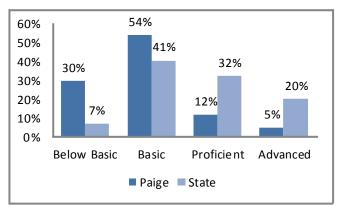
4th Grade Communication Arts



4th Grade Mathematics

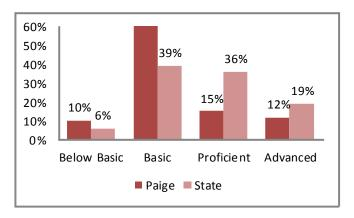


5th Grade Communication Arts



Source: Missouri Department of Elementary and Secondary Education

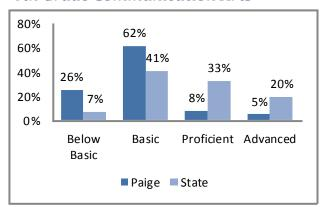
5th Grade Mathematics



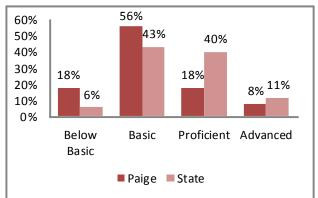
Education

2012 Missouri Assessment Program (MAP), continued

6th Grade Communication Arts

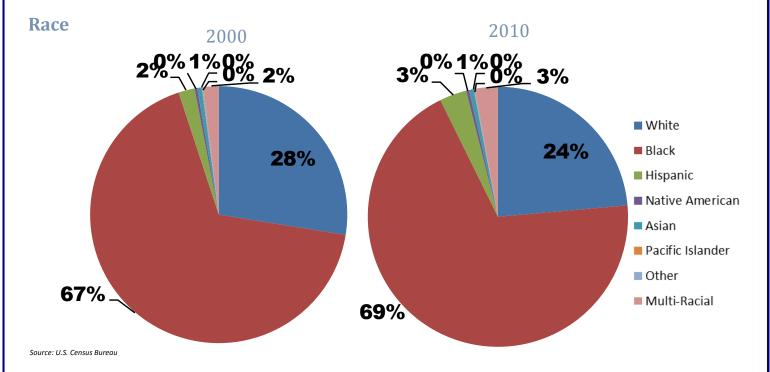


6th Grade Mathematics

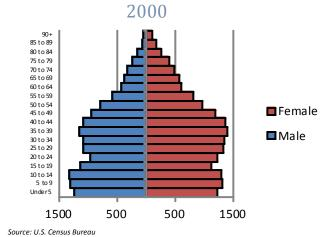


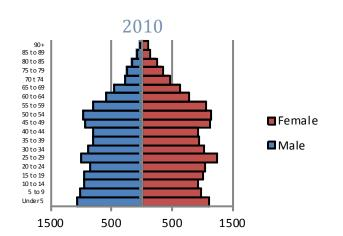
Source: Missouri Department of Elementary and Secondary Education

Demographics



Age by Sex





Family Type with Related Children

	2000	2010	% Change
Total Population	31,581	28,107	-11%
Total Families	7,853	6,854	-13%
Married Families	3,858	2,925	-24%
With Children Under Age 18	1,786	1,131	-37%
Single Father Families	644	663	3%
With Children Under Age 18	363	350	-4%
Female Single Parent Families	3,351	3,266	-3%
With Children Under Age 18	2,501	2,179	-13%

Source: U.S. Census Bureau

Economy

	Paige	Jackson County
Median Income	\$33,698	\$46,252
Unemployment Rate	12.2%	8.8%

Source: U.S. Census

Poverty

	Paige	Jackson County
2000	18.7%	11.9%
2010	24.3%	15.7%

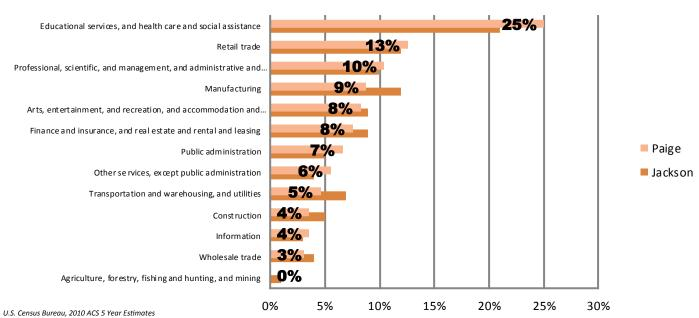
U.S. Census Bureau, 2010 ACS 5 Year Estimates

2010 Poverty Thresholds, Selected Family Types			
Single Individual	Under 65	\$	11,344
Single Individual	65 years and Older	\$	10,458
	One Child	\$	15,030
Single Parent	Two Children	\$	17,568
	No Children	\$	14,602
	One Child	\$	17,552
Two Adults	Two Children	Ş	22,113
	Three Children	Ş	26,023

Note: The United States determines the official poverty rate using poverty thresholds that are issued each year by the Census Bureau. The thresholds represent the annual amount of cash income minimally required to support families of various sizes. A family is counted as poor if its pretax money income is below its poverty threshold. Money income does not include noncash benefits such as public housing, Medicaid, employer-provided health insurance and food stamps.

Source: National Poverty Center

Employment by Industry



Housing

Vacant Houses

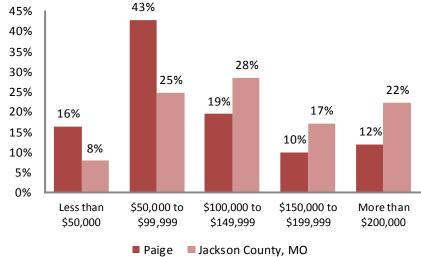


Vacancy Rate

	2000	2010
Paige	8.3%	15.8%
Jackson County	7.6%	12.0%

Source: U.S. Census, 2000, 2010

Home Values



Source: U.S. Census, 2010 ACS 5 Year Estimates

Gross Rent



Housing Characteristics	2000 to 2010 Change
Housing Units	-1%
Tenure Owner Renter	-19% 7%
Units Moved into Previous Five Years	-31%
Age of Housing Stock	2010 Percent
Less than 5 Years	1%
Less than 10 Years	2%
Less than 20 Years	4%
Less than 30 Years	9%
Less than 40 Years	18%
More than 50 Years	82%

Source: U.S. Census, 2010 ACS 5 Year Estimates

■ Paige ■ Jackson County, MO

Source: U.S. Census, 2010 ACS 5 Year Estimates

Community Resources

Parks

		Acres
AGNES PARK	E. 74th St. & Agnes Ave.	1.95
ARLETA PARK	E. 77th St. & Prospect Ave.	4.62
BLENHEIM PARK	Gregory Boulevard & The Paseo	6.93
DANIEL MORGAN BOONE PARK	E. 63rd St. & Euclid Ave.	14.64
DUNN, WILBUR H., PARK	The Paseo & Meyer Boulevard	9.23
HOLMES PARK	Holmes Road & E. 69th St.	9.14
LEGACY EAST PARK	E. 91st St. & Brooklyn Ave.	12.70
MARLBOROUGH COMMUNITY CENTER GROUNDS	8204 The Paseo	0.77
MARLBOROUGH PARK	E. 83rd St. & Park Ave.	18.01
NOBLE PARK	E. 75th St. & Cleveland Ave.	14.30
TOWER PARK	Holmes Road & E. 76th St.	18.64
TOWN FORK CREEK GREENWAY	Blue Parkway & Cleveland Ave., south to E. 59th St. & S.	68.19

Source: Kansas City Dept. of Parks and Recreation

Community Center

Southeast 4201 E. 63rd St. Kansas City MO

Source: Kansas City Dept. of Parks and Recreation

Food Pantry

COVENANT PRESBYTERIAN CHURCH	5931 Swope Parkway	Kansas City	МО
SAINT LOUIS SOCIAL SERVICES	5939 Swope Parkway	Kansas City	МО
SOUTHSIDE ACTIVITY & SERVICE CENTER-FIREHOUSE	7309 Troost Avenue	Kansas City	МО

Source: United Way of Greater Kansas City

Soup Kitchen

SOUTHSIDE ACTIVITY & SERVICE CENTER-FIREHOUSE	7309 Troost Avenue	Kansas City	MO
SOOTHSIDE ACTIVITY & SERVICE CENTER TIME TO COL	7 3 0 3 11 0 0 3 C 7 W C 11 a C	Italiaaa City	1010

Source: United Way of Greater Kansas City

Health Center

Baptist-Lutheran Medical Ctr - Research Medical Ctr. Brookside	6601 Rockhill Rd	Kansas City	МО
Research Medical Ctr	2316 E Meyer Blvd	Kansas City	МО
Research Psychiatric Ctr	2323 E 63rd St	Kansas City	МО

Source: Missouri Department of Health and Senior Services

Community Resources

Nursing Homes

HOLMESDALE HEALTHCARE & REHABILITATION CENTER	8033 HOLMES	KANSAS CITY	МО
GREGORY RIDGE LIVING CENTER	7001 CLEVELAND AVENUE	KANSAS CITY	МО
HIGHLAND NURSING AND REHABILITATION CENTER	904 EAST 68TH ST	KANSAS CITY	МО
SWOPE RIDGE GERIATRIC CENTER	5900 SWOPE PARKWAY	KANSAS CITY	МО
LODGE RESIDENTIAL CARE FACILITY, THE	3860 EAST 60TH ST	KANSAS CITY	МО
HARRIS HOUSE RESIDENTIAL CARE FACILITY, THE	3859 EAST 59TH TERRACE	KANSAS CITY	МО

Source: Missouri Department of Health and Senior Services

Churches

Baptist Church A Living God	7022 Prospect Ave.	Kansas City	МО
Baptist-Trinity Lutheran Legacy Foundation	6601 Rockhill Rd.	Kansas City	МО
Bethel House Of Prayer Pntcstl	2227 E Gregory Blvd	Kansas City	МО
Bethel Pentecostal Church	7945 S Benton Ave	Kansas City	МО
Better Living Ctr	7217 Troost Ave	Kansas City	МО
Carver Baptist Bible Institute	7203 Paseo Blvd.	Kansas City	МО
Calvary Lutheran Church	7500 Oak St	Kansas City	МО
Cathedral Of Praise Faith	1101 E 85th St	Kansas City	МО
Christian Tabernacle Church	7405 Paseo Blvd	Kansas City	МО
Church Of Christ	7300 Prospect Ave	Kansas City	МО
Church of Jesus Christ of Lds	8144 Holmes Rd.	Kansas City	МО
Church Of Jesus Christ Of Lds	8144 Holmes Rd	Kansas City	МО
Church Of The Nazarene	1700 E Meyer Blvd	Kansas City	МО
Church Of The Nazarene	6401 Paseo Blvd	Kansas City	МО
Churchphiladelphia Baptist	8025 Hickman Mills Dr	Kansas City	МО
Convent Of Christ The King	1409 E Meyer Blvd	Kansas City	МО
Covenant Presbyterian Church	5931 Swope Pkwy	Kansas City	МО
Evangel Spritual Temple	8448 Flora Ave.	Kansas City	МО
Faith Tabernacle Deliverance	7134 Prospect Ave	Kansas City	МО
Fellowship Right Baptist Church	7236 Indiana Ave.	Kansas City	МО
Fellowship Baptist Church	7106 Prospect Ave	Kansas City	МО
Freedom Christian Ctr Church	1624 E. 63rd St.	Kansas City	МО
Gethesemene Baptist Church	3800 E 73rd St	Kansas City	МО
Gethsemane Church Of God	2700 E 75th St	Kansas City	МО
Gethsemanebaptist Church	3800 E 73rd St	Kansas City	МО
Glad Tidings Assembly Of God	2830 E 60th St	Kansas City	МО
Glad Tidings Assembly Of God	2801 E. 59th St.	Kansas City	МО
Gospel Mission Baptist Church	7011 Prospect Ave	Kansas City	МО
Grace Baptist Church	7203 Paseo Blvd	Kansas City	МО
Holy Martyrs Church	7801 Paseo Blvd	Kansas City	МО
Hosanna Missionary Baptist Chr	4027 E 67th St	Kansas City	МО
Jehovah's Witnesses	7816 Paseo Blvd	Kansas City	МО
Love & Hope Chr-Jesus Christ	7943 Paseo Blvd	Kansas City	МО

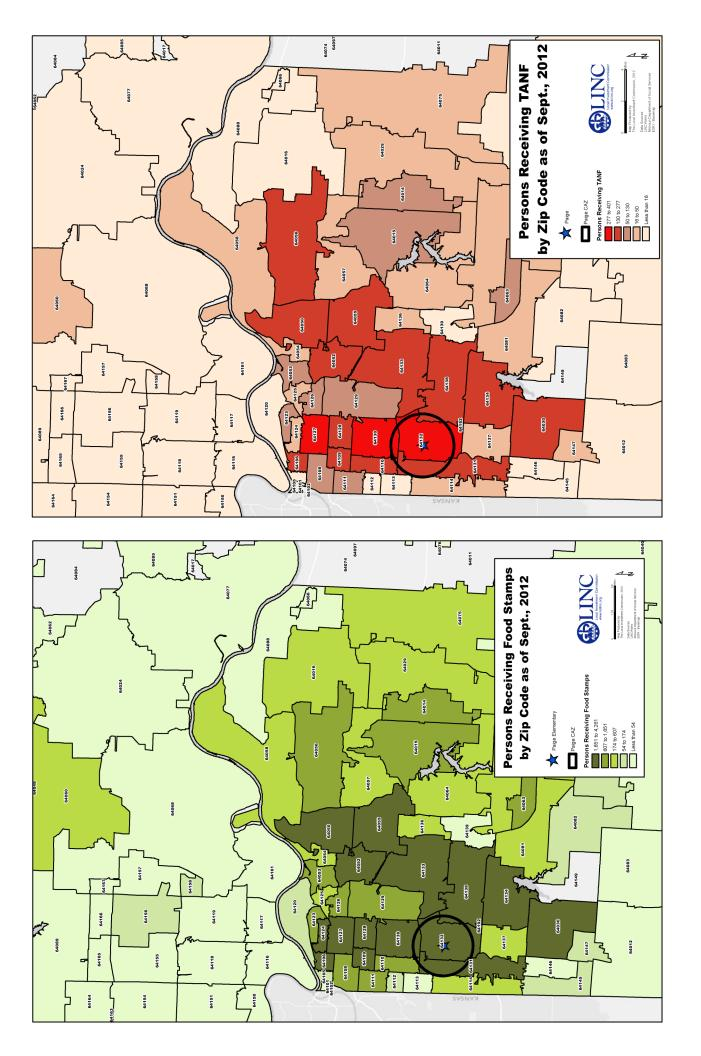
Source: Yellow Pages

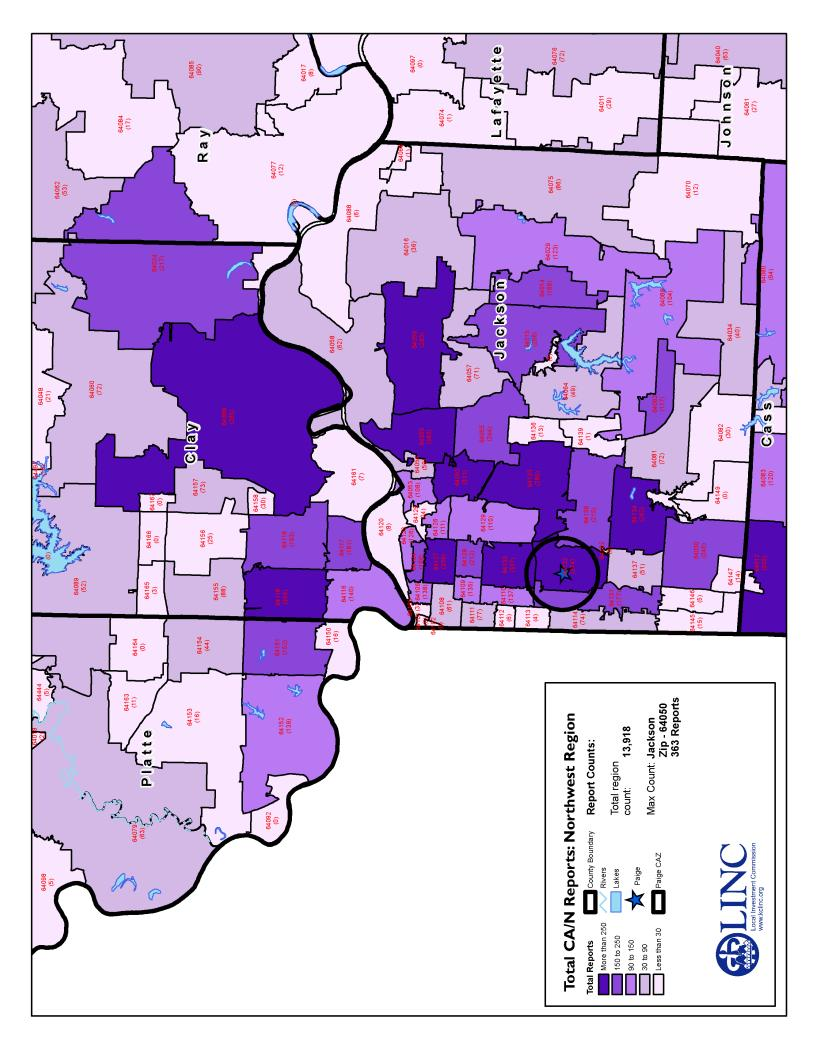
Community Resources

Churches (continued)

Marlborough United Methodist	8216 Paseo Blvd	Kansas City	МО
Memorial Baptist Church	6650 Swope Pkwy	Kansas City	МО
Memorial Christian Outreach Church	3700 E. 67th St.	Kansas City	МО
Morning Star Baptist	1654 E 63rd St	Kansas City	МО
Baptist Church of a Living God	7022 Prospect Ave	Kansas City	МО
New Beginning Ministries	7219 Prospoect Ave.	Kansas City	МО
New Birth Christian Ministries	7947 Prospect Ave	Kansas City	МО
New Hope Tabernacle Of Faith	6140 Prospect Ave	Kansas City	МО
New Life Church Of Christ	7044 Agnes Ave	Kansas City	МО
New Zion Missionary Baptist	8129 Paseo Blvd	Kansas City	МО
Nwms Prayer Line	6401 Paseo Blvd	Kansas City	МО
Olive Street Wesleyan Church	2309 E 81st St	Kansas City	МО
Redemption Ministries	8120 Holmes Rd	Kansas City	МО
Skylight Baptist Church	7101 Chestnut Ave	Kansas City	МО
South-Broadland Presbyterian	7850 Holmes Rd	Kansas City	МО
Southside Christian Church	7304 Cleaveland Ave	Kansas City	МО
St James Anglican Church	8107 Holmes Rd	Kansas City	МО
St John AME Church	3501 E Meyer Blvd	Kansas City	МО
St Louis Church	5930 Swope Pkwy	Kansas City	МО
St Louis Senior Ctr	5930 Swope Pkwy	Kansas City	МО
Sunrise Christian Assembly	1112 E 77th St	Kansas City	МО
Swope Park United Methodist	6300 Swope Pkwy	Kansas City	МО
Swope Parkway United Christian	6130 Swope Pkwy	Kansas City	МО
Swope Parkway United Christian	3482 E. 62nd St.	Kansas City	МО
Temple Of Faith Baptist Church	3000 E Gregory Blvd	Kansas City	МО
Travelers Rest Missionary Baptist	7530 Troost Ave	Kansas City	МО
Trinity Baptist Church	6662 Askew Ave	Kansas City	МО
United Believers Community Chr	7546 Troost Ave	Kansas City	МО
Willis Chapel AME Chr	1854 E 76th St	Kansas City	МО

Source: Yellow Pages





Data Resources

City of Kansas City, Mo.

Jackson County, Mo.

Kansas City Free Health Clinic

Kansas City Parks and Recreation Department

Kansas City Public Schools

Mid-America Regional Council

Missouri Department of Elementary and Secondary Education

Missouri Department of Social Services

Missouri Department of Health and Human Services

United States Census Bureau

United States Department of Housing and Urban Development

United States Department of Labor

United Way of Greater Kansas City

University of Missouri-Kansas City Center for Economic Information

University of Michigan National Poverty Center

Site Data Book developed By: Local Investment Commission (LINC) 2013

All maps, photographs, and tables were developed and/or are property of LINC, unless otherwise noted, and must be cited for external use.

For more information on LINC, please visit: www.kclinc.org