Truman Caring Communities Data Book March 2013

A review and analysis of the community surrounding the Caring Communities site located at Truman Elementary School in Kansas City, Mo.





Introduction

About Caring Communities

Caring Communities was developed by the Local Investment Commission (LINC) to fulfill the role once played by the courthouse square: a place where the community gathers together, shares ideas, and holds neighborhood events. The growth of Caring Communities reflects increasing national interest in creating "community schools."

The LINC Caring Communities effort, which began in 1992, has grown to 80 sites in seven school districts in Kansas City and Jackson County, MO. LINC's school district partners include Kansas City, Independence, Fort Osage, North Kansas City, Hickman Mills, Grandview and Center. Other partners include charter schools, local government, state agencies, and community organizations.

What is a Community School?

A community school is both a place and a set of partnerships between the school and other community stakeholders which leads to improved student learning, stronger families and healthier communities. Community schools are open to everyone—all day, including evenings and weekends. Communitybased organizations or public institutions often work as lead agencies in community schools, helping to mobilize community assets and support students success.

Coalition for Community Schools www.communityschools.org

About This Book

The Truman Caring Communities Data Book is intended to provide useful information for decisionmakers of the Truman community — parents, neighbors, site council members, staff and the general public. We hope the facts, figures and resources contained in this book will help these decisionmakers to better understand their neighborhoods and identify needs and opportunities for better coordination of services. We hope this book will help build on the success of Caring Communities and help it thrive in the future.

To request additional copies of this book, or to suggest improvements for future editions of this book, contact the Truman Caring Communities Site Coordinator. The book is also available to download for free at www.kclinc.org/truman



Truman Caring Communities Established 2007

Erma Wright, Site Coordinator 9601 James A. Reed Rd., Kansas City, MO 64134 (816) 316-8100 ewright@kclinc.org

Community Analysis Zone (CAZ)

The Community Analysis Zone (CAZ) for the Truman community was established using Truman Elementary as a reference point and includes the area within a two -mile radius of the school (the black circle in the map at right). The school catchment area is displayed by the white and blue striped area.

The CAZ overlaps the school boundaries (blue shaded area) and allows for analysis of data about residents, neighborhoods and services within the community served by the Caring Communities site.

For the purpose of this book the boundaries of the Truman CAZ and the "Truman community" are the same, and the terms "CAZ" and "community" are used interchangeably.

Data for the site book was obtained from a number of

umar Sch Burke

resources including but not limited to the City of Kansas City, Mo.; U.S. Census Bureau; Jackson County, Mo.; Missouri Department of Elementary and Secondary Education; Missouri Department of Health and Senior Services; United Way of Greater Kansas City; Missouri Department of Social Services; University of Missouri-Kansas City Center for Economic Information; and University of Michigan National Poverty Center.

Community data was analyzed by census tract (red boundaries) within the CAZ. Census tracts are small, relatively permanent statistical subdivisions of a county delineated by local participants as part of the U.S. Census Bureau's Participant Statistical Areas Program. The U.S. Census Bureau delineated census tracts in situations where no local participant existed or where local or tribal governments declined to participate. Census tracts generally have between 1,500 and 8,000 people, with an optimum size of 4,000 people. (Source: U.S. Census Bureau).

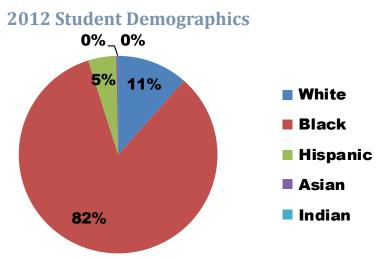
Education

Truman Elementary

Total 2012 Enrollment: 413

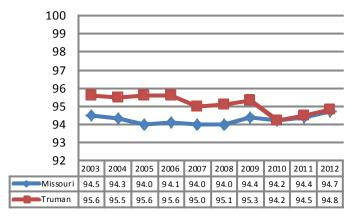
Ms. Rhonda Gavel, Principal

9601 James A. Reed Rd., Kansas City, MO 64135 (816) 316-8100 rhondag@hickmanmills.org



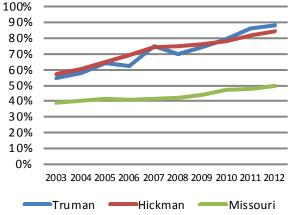
Source: Missouri Department of Elementary and Secondary Education

2012 Student Attendance Rate



Source: Missouri Department of Elementary and Secondary Education

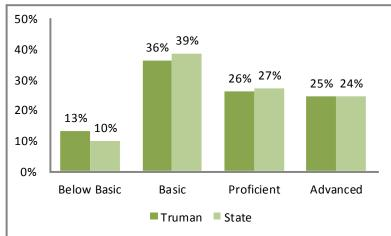




Source: Missouri Department of Secondary an d Elementary Education

2012 Missouri Assessment Program (MAP)

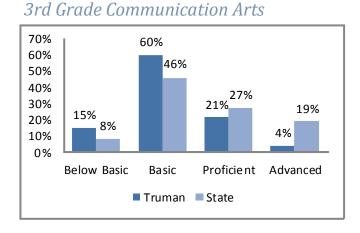
5th Grade Science



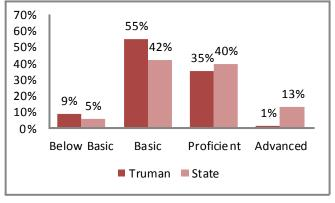
Source: Missouri Department of Elementary and Secondary Education

Education

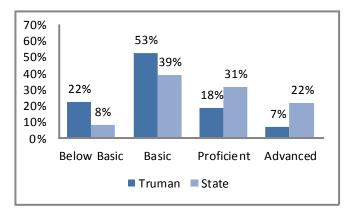
2012 Missouri Assessment Program (MAP), continued



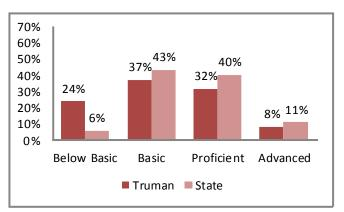
3rd Grade Mathematics



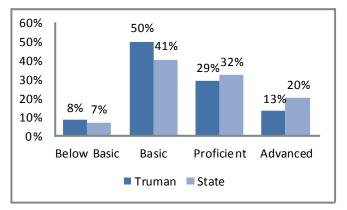
4th Grade Communication Arts



4th Grade Mathematics

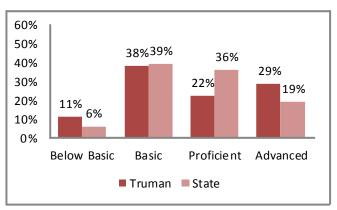


5th Grade Communication Arts

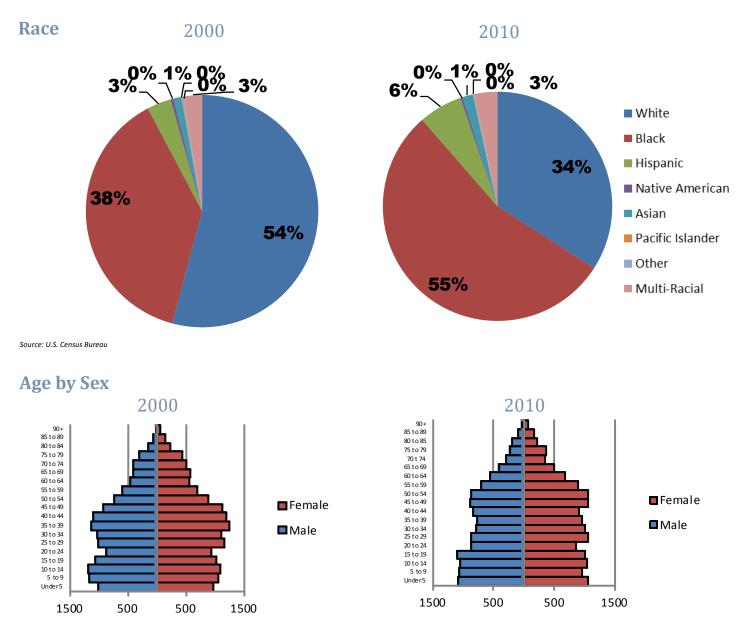


Source: Missouri Department of Elementary and Secondary Education

5th Grade Mathematics



Demographics



Source: U.S. Census Bureau

Family Type with Related Children

	2000	2010	% Change
Total Population	28,649	26,943	-6%
Total Families	7,551	6,872	-9%
Married Families	5,072	3,752	-26%
With Children Under Age 18	2,337	1,588	-32%
Single Father Families	507	635	25%
With Children Under Age 18	303	380	25%
Female Single Parent Families	1,973	2,485	26%
With Children Under Age 18	1,412	1,765	25%

Source: U.S. Census Bureau

Economy

	Truman	Jackson County
Median Income	\$45,298	\$46,252
Unemployment Rate	11.1%	8.8%

U.S. Census Bureau, 2010 ACS 5 Year Estimates

Poverty

	Truman	Jackson County
2000	8.3%	11.9%
2010	15.9%	15.7%

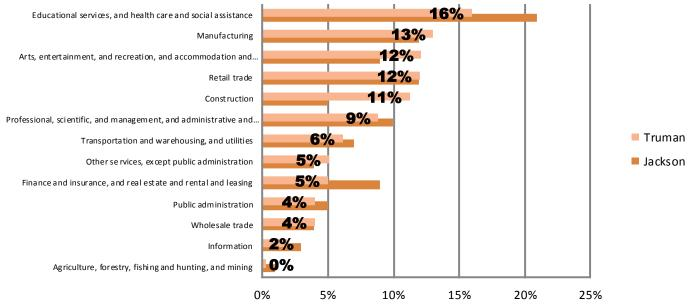
2010 Poverty Thresholds, Selected Family Types			
Single Individual	Under 65	\$	11,344
Single mulvidual	65 years and Older	\$	10,458
	One Child	\$	15,030
Single Parent	Two Children	\$	17,568
	No Children	\$	14,602
	One Child	\$	17,552
Two Adults	Two Children	Ş	22,113
	Three Children	Ş	26,023

U.S. Census Bureau, 2010 ACS 5 Year Estimates

Note: The United States determines the official poverty rate using poverty thresholds that are issued each year by the Census Bureau. The thresholds represent the annual amount of cash income minimally required to support families of various sizes. A family is counted as poor if its pretax money income is below its poverty threshold. Money income does not include noncash benefits such as public housing, Medicaid, employer-provided health insurance and food stamps.

Source: National Poverty Center

Employment by Industry



U.S. Census Bureau, 2010 ACS 5 Year Estimates

Housing

Vacant Houses

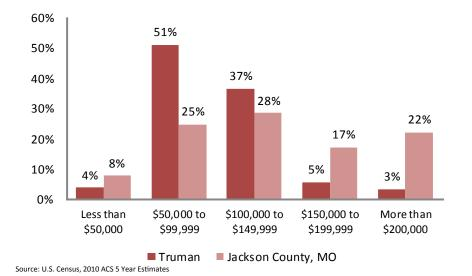


Vacancy Rate

	2000	2010
Truman	4.4%	10.0%
Jackson County	7.6%	12.0%

Source: U.S. Census, 2000, 2010

Home Values



Gross Rent



Unuructoristics	Change
Housing Units	-3%
Tenure	
Owner	-15%
Renter	6%
Units Moved into	-32%
Previous Five Years	
Age of	2010
Housing Stock	Percent
Less than 5 Years	1%
Less than 10 Years	2%
Less than 20 Years	6%
Less than 30 Years	15%
Less than 40 Years	33%
More than 50 Years	67%

Housing

Characteristics

2000 to

2010

Source: U.S. Census, 2010 ACS 5 Year Estimates

Community Resources

Parks

		Acres
BANNISTER PARK	9800 James A. Reed Road	13.67
CLARK-KETTERMAN ATHLETIC FIELD	E. 107th St. & Skiles Ave.	35.51
DARTER, JERRY, PARK	E. 105th St. & Hillcrest Road	24.11
EWING PARK	E. 107th St. & Ewing Ave.	0.28
FRENCH TRACT	Bannister Road (95th St.	12.65
ISER PARK	E. 112th Terr. & Sycamore Ave.	10.65
LITTLE BLUE TRACE PARK	Multiple Entrances	1,856
LONGVIEW LAKE	Multiple Entrances	4,852
REED, JAMES A., PARK	E. 89th St. & James A. Reed Road	12.13
SCHUMACHER PARK	6201 E. 93rd St.	1.30
SYCAMORE PARK	E. 108th St. & Sycamore Ave.	8.60
WHITE OAK PARK	E. 89th St. & Crescent Ave.	24.67
WOODGATE PARK	E. 97th St. & Elm Ave.	6.35

Source: City of Kansas City Dept. of Parks and Recreation

Food Pantries

COMMUNITY ASSISTANCE COUNCIL	10901 Blue Ridge	Kansas City	MO
ISLAMIC SOCIETY OF GREATER KANSAS CITY	8501 E. 99th Street	Kansas City	MO
SAINT REGIS FOOD PANTRY	8941 James A. Reed Road	Kansas City	MO

Source: United Way of Greater Kansas City

Health Centers

Crittenton Center Hospital	10918 Elm Av	Kansas City	MO
----------------------------	--------------	-------------	----

Source: Missouri Department of Health and Senior Services

Nursing Homes

BLUE RIDGE NURSING HOME	7505 EAST 87TH ST	KANSAS CITY	MO
JEANNE JUGAN CENTER	8745 JAMES A REED ROAD	KANSAS CITY	MO

Source: Missouri Department of Health and Senior Services

Community Centers

Hillcrest 10401 Hillcrest Road Kansas City MO

Source: City of Kansas City Dept. of Parks and Recreation

Community Resources

Churches

Churches			
Arborknoll Assembly	9701 James A Reed Rd	Kansas City	MO
Arborknoll Gospel Assembly Church	9633 James A. Reed Rd.	Kansas City	MO
Bannister Road Baptist Church	7503 E Bannister Rd	Kansas City	MO
Besonia Baptist Church	9910 E Bannister Rd	Kansas City	MO
Blue Ridge Baptist Temple	10306 Blue Ridge Blvd	Kansas City	MO
Blue Ridge Bible Church	8524 Blue Ridge Blvd	Raytown	MO
Blue Ridge Church Of Christ	9603 Blue Ridge Blvd	Kansas City	MO
Bread Of Life East Church	7223 E. Bannister Rd.	Kansas City	MO
Broadview Christian Church	9101 Blue Ridge Blvd	Kansas City	MO
Canaan Worship Center	5333 E. Bannister Rd.	Kansas City	MO
Calvary Assembly Of God Church	9320 Elm Ave	Kansas City	MO
Christian Life Church	7005 E 102nd St	Kansas City	MO
Christian Tabernacle	7217 E 87th St	Kansas City	MO
Church Of God Seventh Day	9207 Old Santa Fe Rd	Kansas City	MO
Church Of The Nazarene	10508 Hillcrest Rd	Kansas City	MO
Community Church Of The Frsqr	9301 E 87th St	Raytown	MO
Community of Christ	9801 Blue Ridge Blvd.	Kansas City	MO
Concord Fortress Of Hope	7710 E 102nd St	Kansas City	MO
Covenant Reformed Church	9511 Lane Ave	Kansas City	MO
Crosspoint Community Church	10508 Hillcrest Rd.	Kansas City	MO
Faith Presbyterian Church	8301 James A Reed Rd	Raytown	MO
Fountain Of Blessings Ministry	11000 Ruskin Way	Kansas City	MO
Genesis Missionary Bapt Church	7705 E 87th St	Raytown	MO
Greater Bethel Missionary Baptist	9201 Eastern Ave	Kansas City	MO
Greater Works CME Church	7424 E 107th St	Kansas City	MO
Jehovah's Witnesses	10000 James A. Reed Rd.	Kansas City	MO
Jehovah's Witnesses	8105 E. 92nd Ter.	Kansas City	MO
Journey Foursquare Church	9301 E. 87th St.	Raytown	MO
Lane Avenue Baptist Church	9003 E 87th St	Raytown	MO
Light of Light Christian	7223 E. Bannister Rd.	Kansas City	MO
Loma Vista Assembly Of God	9200 Blue Ridge Blvd	Kansas City	MO
Loma Vista Baptist Church	8622 Blue Ridge Blvd	Raytown	MO
Malachi Missionary Bapt Church	8511 Oldham Rd	Kansas City	MO
New Beginnings Ministries	11030 Booth Ave	Kansas City	MO
New Birth Baptist Church	9201 E Bannister Rd	Kansas City	MO
New Vision Christian Church	9101 Blue Ridge Blvd.	Kansas City	MO
Peace Lutheran Church	8240 Blue Ridge Blvd	Raytown	MO
Refreshing Water Worship Ctr	8218 E Bannister Rd	Kansas City	MO
Ruskin Heights Lutheran Church	10801 Ruskin Way	Kansas City	MO
Ruskin Heights Presbyterian	11000 Ruskin Way	Kansas City	MO
South Kansas City Baptist Chr			
St John Francis Rigis Church	10200 James A Reed Rd	Kansas City	MO

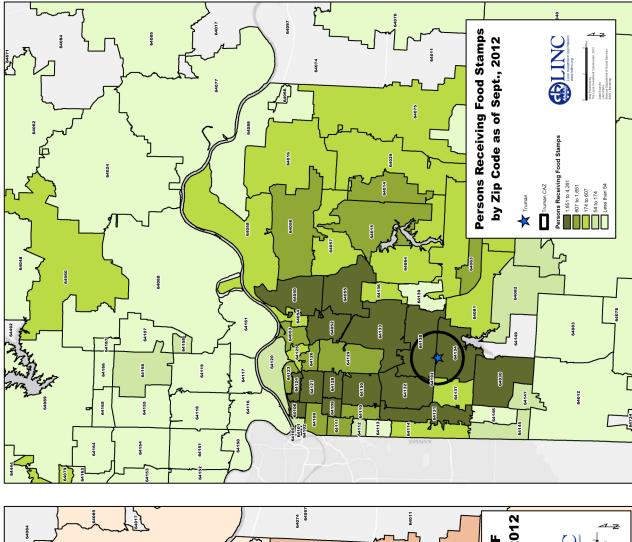
Source: Yellow Pages

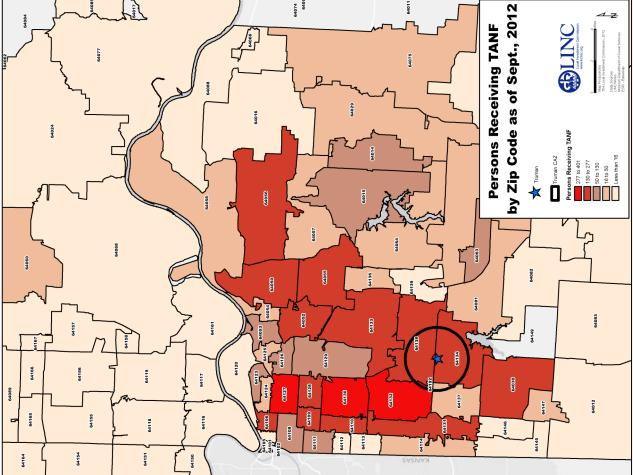
Community Resources

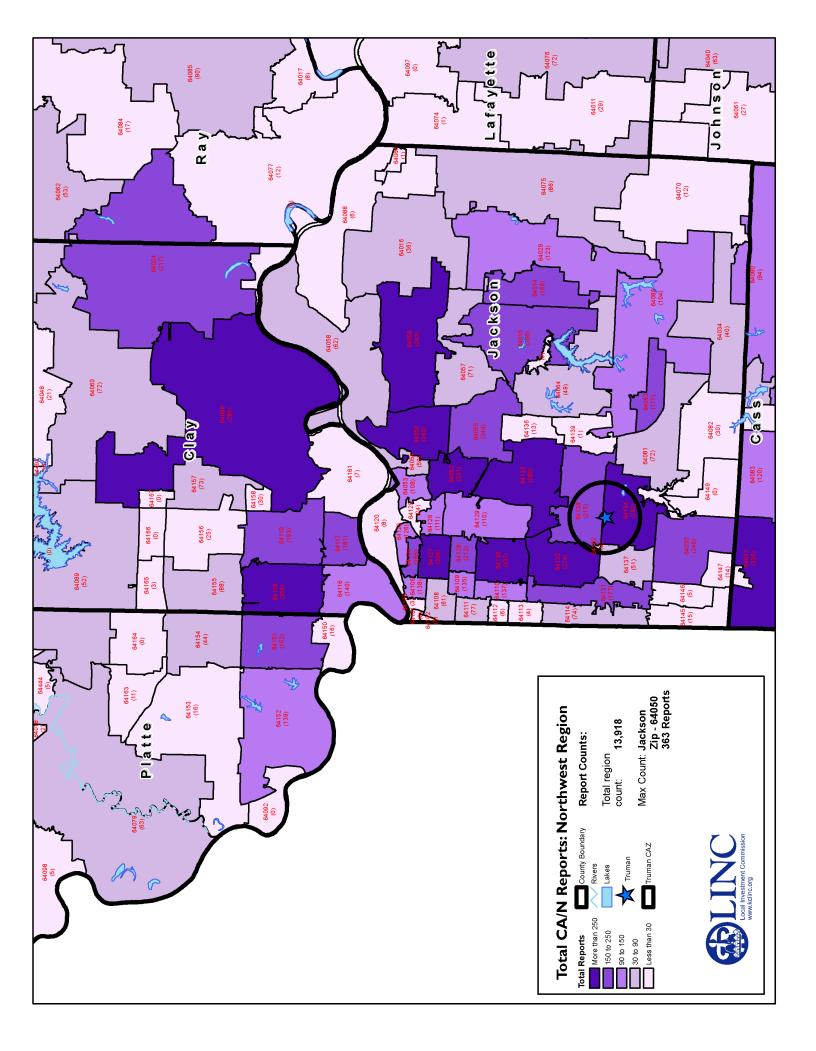
Churches (continued)

St Luke's United Methodist Chr	9420 James A Reed Rd	Kansas City	MO
St Paul's Nazarene Church	8500 E 80th Ter	Kansas City	МО
St Peter's Full Gospel Baptist	7223 E Bannister Rd	Kansas City	МО
There Is Hope Fellowship Ctr	10801 Ruskin Way	Kansas City	MO
Victory Baptist Church	9601 Blue Ridge Blvd	Kansas City	МО

Source: Yellow Pages







Data Resources

City of Kansas City, Mo. Jackson County, Mo. Kansas City Free Health Clinic Kansas City Parks and Recreation Department Kansas City Public Schools Mid-America Regional Council Missouri Department of Elementary and Secondary Education **Missouri Department of Social Services** Missouri Department of Health and Human Services United States Census Bureau United States Department of Housing and Urban Development United States Department of Labor United Way of Greater Kansas City University of Missouri-Kansas City Center for Economic Information University of Michigan National Poverty Center

Site Data Book developed By: Local Investment Commission (LINC) 2013

All maps, photographs, and tables were developed and/or are property of LINC, unless otherwise noted, and must be cited for external use.

> For more information on LINC, please visit: www.kclinc.org