# Ingels Caring Communities

Data Book March 2013

A review and analysis of the community surrounding the Caring Communities site located at Ingels Elementary School in Kansas City, Mo.





# Introduction

## **About Caring Communities**

Caring Communities was developed by the Local Investment Commission (LINC) to fulfill the role once played by the courthouse square: a place where the community gathers together, shares ideas, and holds neighborhood events. The growth of Caring Communities reflects increasing national interest in creating "community schools."

The LINC Caring Communities effort, which began in 1992, has grown to 80 sites in seven school districts in Kansas City and Jackson County, MO. LINC's school district partners include Kansas City, Independence, Fort Osage, North Kansas City, Hickman Mills, Grandview and Center. Other partners include charter schools, local government, state agencies, and community organizations.

# What is a Community School?

A community school is both a place and a set of partnerships between the school and other community stakeholders which leads to improved student learning, stronger families and healthier communities. Community schools are open to everyone—all day, including evenings and weekends. Community-based organizations or public institutions often work as lead agencies in community schools, helping to mobilize community assets and support students success.

**Coalition for Community Schools** www.communityschools.org

#### **About This Book**

The Ingels Caring Communities Data Book is intended to provide useful information for decision-makers of the Ingels community — parents, neighbors, site council members, staff and the general public. We hope the facts, figures and resources contained in this book will help these decision-makers to better understand their neighborhoods and identify needs and opportunities for better coordination of services. We hope this book will help build on the success of Caring Communities and help it thrive in the future.

To request additional copies of this book, or to suggest improvements for future editions of this book, contact the Ingels Caring Communities Site Coordinator. The book is also available to download for free at www.kclinc.org/ingels



Ingels Caring Communities Established 2007

Angela Myres, Site Coordinator 11600 Food Lane, Kansas City, MO 64134 (816) 316-7850 amyres@kclinc.org

## **Community Analysis Zone (CAZ)**

The Community Analysis Zone (CAZ) for the Ingels community was established using Ingels Elementary as a reference point and includes the area within a two-mile radius of the school (the black circle in the map at right). The school catchment area is displayed by the white and blue striped area.

The CAZ overlaps the school boundaries (blue shaded area) and allows for analysis of data about residents, neighborhoods and services within the community served by the Caring Communities site.

For the purpose of this book the boundaries of the Ingels CAZ and the "Ingels community" are the same, and the terms "CAZ" and "community" are used interchangeably.

Data for the site book was obtained from a number of resources including but not limited to the City of Kansas City, Mo.; U.S. Census Bureau; Jackson

County, Mo.; Missouri Department of Elementary and Secondary Education; Missouri Department of Health and Senior Services; United Way of Greater Kansas City; Missouri Department of Social Services; University of Missouri-Kansas City Center for Economic Information; and University of Michigan National Poverty Center.

Community data was analyzed by census tract (red boundaries) within the CAZ. Census tracts are small, relatively permanent statistical subdivisions of a county delineated by local participants as part of the U.S. Census Bureau's Participant Statistical Areas Program. The U.S. Census Bureau delineated census tracts in situations where no local participant existed or where local or tribal governments declined to participate. Census tracts generally have between 1,500 and 8,000 people, with an optimum size of 4,000 people. (Source: U.S. Census Bureau.)

# **Education**

## **Ingels Elementary**

Total 2012 Enrollment: 393

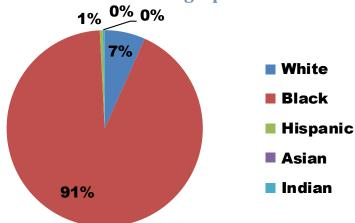
Mrs. Lisa Smith, Principal

11600 Food Lane, Kansas City, MO 64134

(816) 316-7850

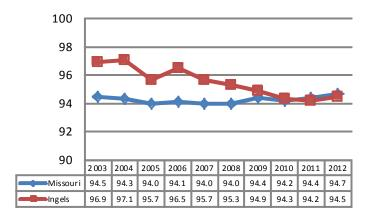
lisas@hickmanmills.org





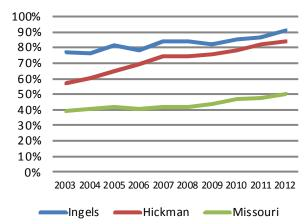
Source: Missouri Department of Elementary and Secondary Education

#### 2012 Student Attendance Rate



 $Source: {\it Missouri Department of Elementary and Secondary Education}$ 

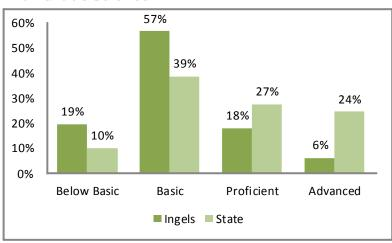
#### Free/Reduced Lunch



Source: Missouri Department of Secondary and Elementary Education

# 2012 Missouri Assessment Program (MAP)

#### 5th Grade Science

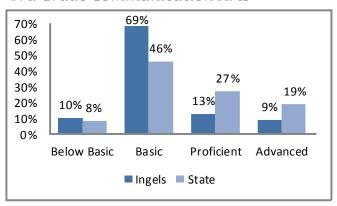


Source: Missouri Department of Elementary and Secondary Education

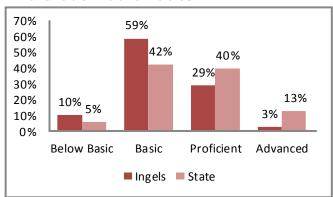
# **Education**

#### 2012 Missouri Assessment Program (MAP), continued

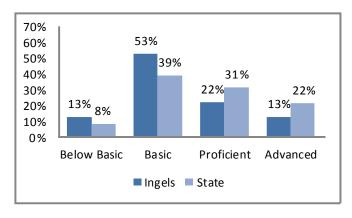
#### 3rd Grade Communication Arts



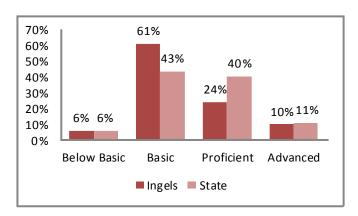
#### 3rd Grade Mathematics



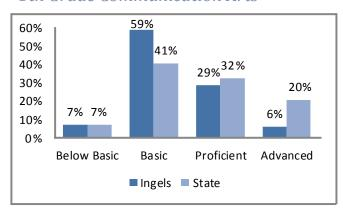
#### 4th Grade Communication Arts



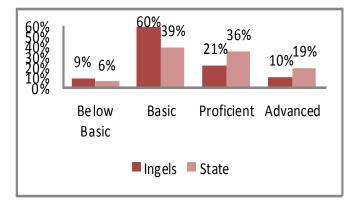
#### 4th Grade Mathematics



#### 5th Grade Communication Arts

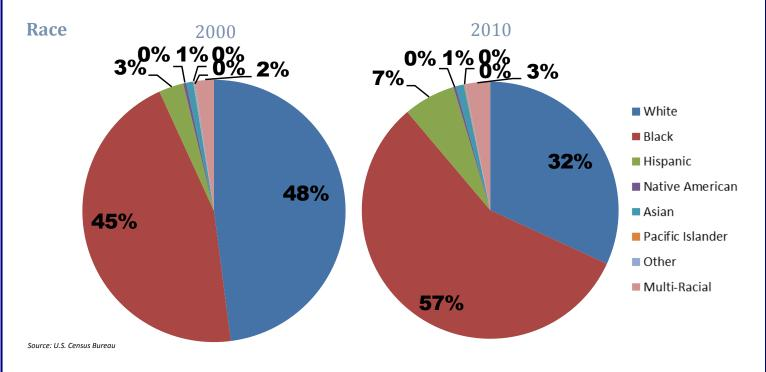


# 5th Grade Mathematics

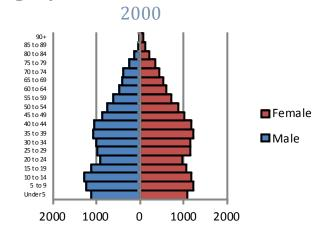


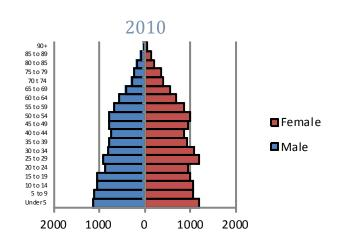
Source: Missouri Department of Elementary and Secondary Education

# **Demographics**



## Age by Sex





Source: U.S. Census Bureau

## **Family Type with Related Children**

	2000	2010	% Change
Total Population	28,887	26,977	-7%
Total Families	7,527	6,689	-11%
Married Families	4,891	3,489	-29%
With Children Under Age 18	2,330	1,520	-35%
Single Father Families	536	603	13%
With Children Under Age 18	349	372	7%
Female Single Parent Families	2,100	2,597	24%
With Children Under Age 18	1,574	1,920	22%

Source: U.S. Census Bureau

# **Economy**

	Ingels	Jackson County
Median Income	\$42,419	\$46,252
<b>Unemployment Rate</b>	10.2%	8.8%

Source: U.S. Census

#### **Poverty**

	Ingels	Jackson County
2000	9.3%	11.9%
2010	18.4%	15.7%

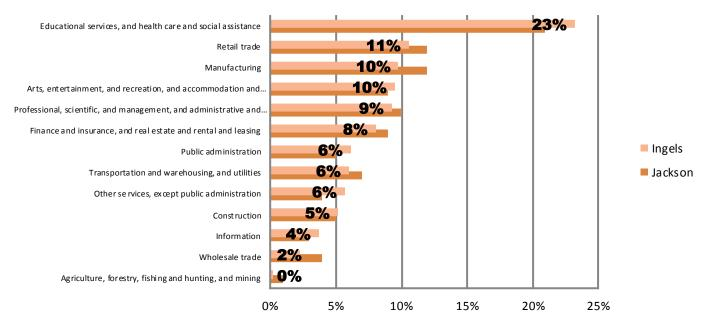
U.S. Census Bureau, 2010 ACS 5 Year Estimates

2010 Poverty Thresholds, Selected Family Types			
Single Individual	Under 65	\$	11,344
Single Individual	65 years and Older	\$	10,458
	One Child	\$	15,030
Single Parent	Two Children	\$	17,568
	No Children	\$	14,602
	One Child	\$	17,552
Two Adults	Two Children	\$	22,113
	Three Children	\$	26,023

Note: The United States determines the official poverty rate using poverty thresholds that are issued each year by the Census Bureau. The thresholds represent the annual amount of cash income minimally required to support families of various sizes. A family is counted as poor if its pretax money income is below its poverty threshold. Money income does not include noncash benefits such as public housing, Medicaid, employer-provided health insurance and food stamps.

Source: National Poverty Center

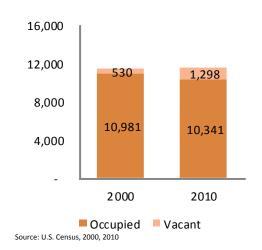
## **Employment by Industry**



U.S. Census Bureau, 2010 ACS 5 Year Estimates

# Housing

#### **Vacant Houses**

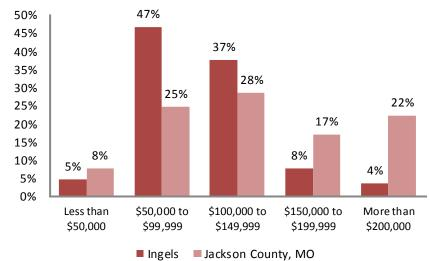


#### **Vacancy Rate**

	2000	2010
Ingels	4.6%	11.1%
<b>Jackson County</b>	7.6%	12.0%

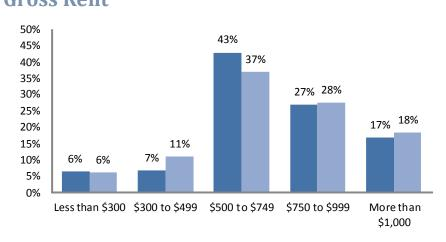
Source: U.S. Census, 2000, 2010

## **Home Values**



Source: U.S. Census, 2010 ACS 5 Year Estimates

# **Gross Rent**



Housing Characteristics	2000 to 2010 Change
Housing Units	1%
Tenure Owner Renter	-19% 19%
Units Moved into Previous Five Years	-28%
Age of Housing Stock	2010 Percent
Less than 5 Years	1%
Less than 10 Years	3%
Less than 20 Years	8%
Less than 30 Years	19%
Less than 40 Years	44%
More than 50 Years	56%

Source: U.S. Census, 2010 ACS 5 Year Estimates

■ Ingels ■ Jackson County, MO Source: U.S. Census, 2010 ACS 5 Year Estimates

# **Community Resources**

#### **Parks**

		Acres
CLARK-KETTERMAN ATHLETIC FIELD	E. 107th St. & Skiles Ave.	35.51
DARTER, JERRY, PARK	E. 105th St. & Hillcrest Road	24.11
EWING PARK	E. 107th St. & Ewing Ave.	0.28
INGELS PARK	E. 118th St. & Bristol Ave.	5.70
ISER PARK	E. 112th Terr. & Sycamore Ave.	10.65
LONGVIEW TRACT	7101 Longview Road	21.54
RUSKIN WAY PARK	E. 114th St. & Ruskin Way	5.13
SYCAMORE PARK	E. 108th St. & Sycamore Ave.	8.60
TERRACE PARK	E. 115th St. & Cleveland Ave.	4.29

Source: City of Kansas City Dept. of Parks and Recreation

#### **Food Pantries**

COMMUNITY ASSISTANCE COUNCIL	10901 Blue Ridge	Kansas City	МО
CORONATION OF OUR LADY CATHOLIC CHURCH	13000 Bennington Street	Grandview	МО
GRANDVIEW CHURCH OF CHRIST	12500 Grandview Road	Grandview	МО
NEW LIFE IN CHRIST - HELPING HANDS FOOD PANTRY	12401 Byars Rd.	Grandview	МО
SALVATION ARMY - GRANDVIEW-SOUTHLAND	6111 E. 129th Street	Grandview	МО
SECOND MISSIONARY BAPTIST CHURCH	5111 Harry Truman Drive	Grandview	МО

Source: United Way of Greater Kansas City

#### **Health Centers**

Crittenton Center Hospital	10918 Elm Av	Kansas City	МО
ReDiscover Mental Health	6801 E 117th St	Kansas City	МО

Source: Missouri Department of Health and Senior Services

## **Community Center**

|--|

Source: City of Kansas City Dept. of Parks and Recreation

# **Nursing Homes**

LIES CARS CENTER OF CRANDAUS	6304 FAST 435TH 6TREET	60 AND (15) 41	
LIFE CARE CENTER OF GRANDVIEW	6301 EAST 125TH STREET	GRANDVIEW	MO

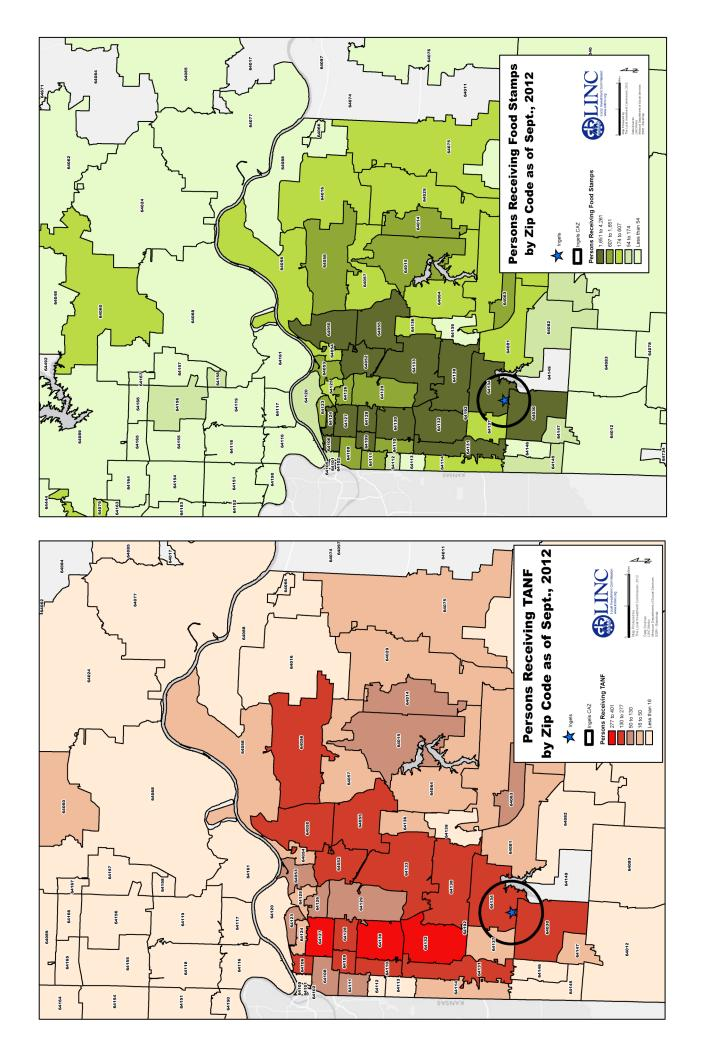
Source: Missouri Department of Health and Senior Services

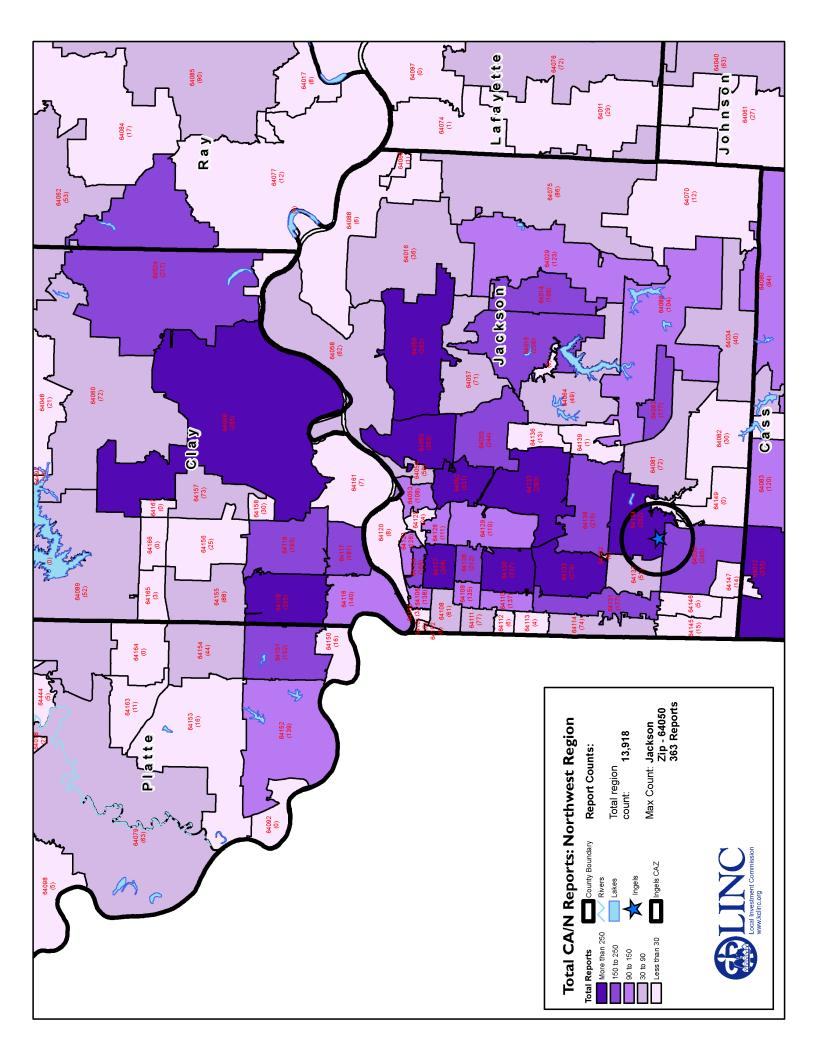
# **Community Resources**


# Churches

Churches	1		
Ascension Presbyterian Church	11712 Blue Ridge Blvd	Kansas City	MO
Blue Ridge Baptist Temple	10306 Blue Ridge Blvd	Kansas City	MO
Christ Our Redeemer AME Chr	8607 Longview Rd	Kansas City	MO
Christian Life Church	7005 E 102nd St	Kansas City	MO
Church Of The Nazarene	10508 Hillcrest Rd	Kansas City	МО
Community of Christ	12600 Byars Rd.	Grandview	МО
Concord Fortress Of Hope	7710 E 102nd St	Kansas City	МО
Coronation Of Our Lady	13000 Bennington Ave	Grandview	МО
Crosspoint Community Church	10508 Hillcrest Rd.	Kansas City	МО
Faith Bible Church	10827 Grandview Rd	Kansas City	МО
Faith Ministries World Otrch	12222 Blue Ridge Ext	Grandview	МО
Fountain Of Blessings Ministry	11000 Ruskin Way	Kansas City	МО
Fountain Of Life Outreach Ctr	11230 Bristol Ter	Kansas City	МО
Grandview Assembly Of God	12400 Grandview Rd	Grandview	МО
Grandview Church Of Christ	12500 Grandview Rd	Grandview	МО
Grandview United Methodist Chr	12613 Grandview Rd	Grandview	МО
Greater Works CME Church	7424 E 107th St	Kansas City	МО
Heart Of America United Pent	11424 Grandview Rd	Kansas City	МО
Hickman Mills Church Of Christ	11610 S Us Highway 71	Kansas City	МО
Hickman Mills Community Chrstn	5809 E Red Bridge Rd	Kansas City	МО
House of Refuge Familiy Worship Center	10816 Hillcrest Rd.	Kansas City	Мо
International House Of Prayer	12404 Blue Ridge Blvd	Grandview	МО
Longview United Methodist Chr	7205 Longview Rd	Kansas City	МО
Makeover Ministries	11116 Blue Ridge Blvd	Kansas City	МО
Memorial Missionary Baptist Church	11424 Hickman Mills Dr.	Kansas City	МО
New Beginning Ministries	12144 Blue Ridge Ext	Grandview	МО
New Beginnings Ministries	11030 Booth Ave	Kansas City	МО
New Life Missionary Bapt Chr	12416 Grandview Rd	Grandview	МО
Prince Of Peace Lutheran Chr	13031 Winchester Ave	Grandview	MO
Red Bridge Baptist Church	4901 E Red Bridge Rd	Kansas City	MO
Ruskin Heights Lutheran Church	10801 Ruskin Way	Kansas City	МО
Ruskin Heights Presbyterian	11000 Ruskin Way	Kansas City	МО
Salvation Army	6111 E 129th St	Grandview	МО
Second Missionary Baptist Chr	5111 Harry S Truman Dr	Grandview	МО
St Matthew Apostle Church	8001 Longview Rd	Kansas City	МО
St Timothy Fellowship	6809 Longview Rd	Kansas City	МО
Terrace Lake United Methodist	4500 E Red Bridge Rd	Kansas City	МО
There Is Hope Fellowship Ctr	10801 Ruskin Way	Kansas City	МО
Trinity Bible Church	10816 Hillcrest Rd	Kansas City	МО
Trinity Temple Church - God in Christ	11922 Food Ln	Grandview	МО
United Believers Community Chr South Campus	5600 E 112th Ter.	Kansas City	МО

Source: Yellow Pages







# **Data Resources**



Site Data Book developed By: Local Investment Commission (LINC) 2013
All maps, photographs, and tables were developed and/or are property of LINC, unless otherwise noted, and must be cited for external use.
For more information on LINC, please visit: www.kclinc.org