Dobbs Caring Communities

Data Book March 2013

A review and analysis of the community surrounding the Caring Communities site located at Dobbs Elementary School in Kansas City, Mo.





Introduction

About Caring Communities

Caring Communities was developed by the Local Investment Commission (LINC) to fulfill the role once played by the courthouse square: a place where the community gathers together, shares ideas, and holds neighborhood events. The growth of Caring Communities reflects increasing national interest in creating "community schools."

The LINC Caring Communities effort, which began in 1992, has grown to 80 sites in seven school districts in Kansas City and Jackson County, MO. LINC's school district partners include Kansas City, Independence, Fort Osage, North Kansas City, Hickman Mills, Grandview and Center. Other partners include charter schools, local government, state agencies, and community organizations.

What is a Community School?

A community school is both a place and a set of partnerships between the school and other community stakeholders which leads to improved student learning, stronger families and healthier communities. Community schools are open to everyone—all day, including evenings and weekends. Community-based organizations or public institutions often work as lead agencies in community schools, helping to mobilize community assets and support students success.

Coalition for Community Schools www.communityschools.org

About This Book

The Dobbs Caring Communities Data Book is intended to provide useful information for decision-makers of the Dobbs community — parents, neighbors, site council members, staff and the general public. We hope the facts, figures and resources contained in this book will help these decision-makers to better understand their neighborhoods and identify needs and opportunities for better coordination of services. We hope this book will help build on the success of Caring Communities and help it thrive in the future.

To request additional copies of this book, or to suggest improvements for future editions of this book, contact the Dobbs Caring Communities Site Coordinator. The book is also available to download for free at www.kclinc.org/dobbs



Dobbs Caring Communities Established 2007

Jaelean Wofford, Site Coordinator 9400 Eastern, Kansas City, MO 64138 (816) 316-7800 jwofford@kclinc.org

Community Analysis Zone (CAZ)

The Community Analysis Zone (CAZ) for the Dobbs community was established using Dobbs Elementary as a reference point and includes the area within a two-mile radius of the school (the black circle in the map at right). The school catchment area is displayed by the white and blue striped area.

The CAZ overlaps the school boundaries (blue shaded area) and allows for analysis of data about residents, neighborhoods and services within the community served by the Caring Communities site.

For the purpose of this book the boundaries of the Dobbs CAZ and the "Dobbs community" are the same, and the terms "CAZ" and "community" are used interchangeably.

Data for the site book was obtained from a number of resources including but not limited to the City of Kansas City, Mo.; U.S. Census Bureau; Jackson

County, Mo.; Missouri Department of Elementary and Secondary Education; Missouri Department of Health and Senior Services; United Way of Greater Kansas City; Missouri Department of Social Services; University of Missouri-Kansas City Center for Economic Information; and University of Michigan National Poverty Center.

Community data was analyzed by census tract (red boundaries) within the CAZ. Census tracts are small, relatively permanent statistical subdivisions of a county delineated by local participants as part of the U.S. Census Bureau's Participant Statistical Areas Program. The U.S. Census Bureau delineated census tracts in situations where no local participant existed or where local or tribal governments declined to participate. Census tracts generally have between 1,500 and 8,000 people, with an optimum size of 4,000 people. (Source: U.S. Census Bureau.)

Education

Dobbs Elementary

Total 2012 Enrollment: 437

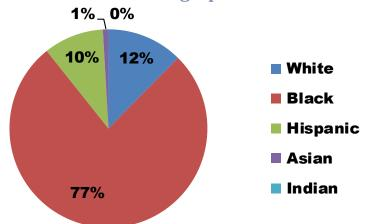
Mr. Rick Wadlow, Principal

9400 Eastern, Kansas City, MO 64138

(816) 316-7800

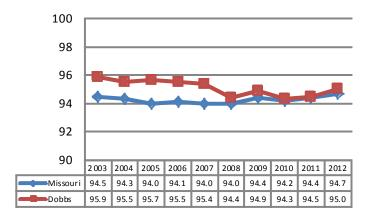
rickw@hickmanmills.org

2012 Student Demographics



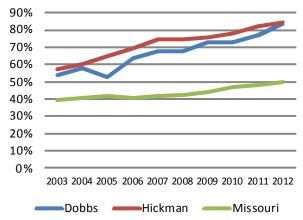
Source: Missouri Department of Elementary and Secondary Education

2012 Student Attendance Rate



Source: Missouri Department of Elementary and Secondary Education

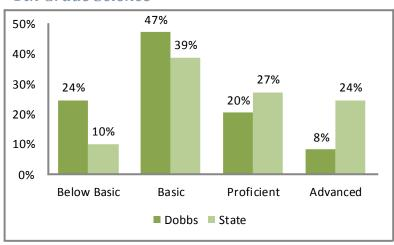
Free/Reduced Lunch



Source: Missouri Department of Secondary and Elementary Education

2012 Missouri Assessment Program (MAP)

5th Grade Science

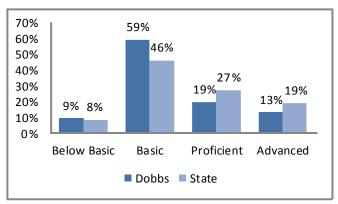


Source: Missouri Department of Elementary and Secondary Education

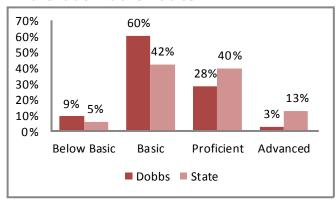
Education

2012 Missouri Assessment Program (MAP), continued

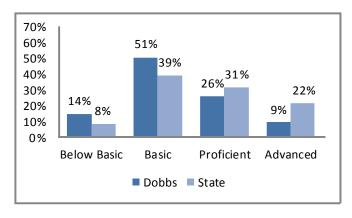
3rd Grade Communication Arts



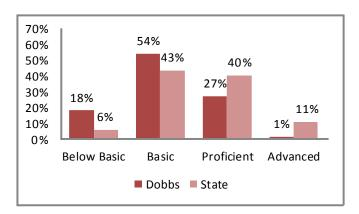
3rd Grade Mathematics



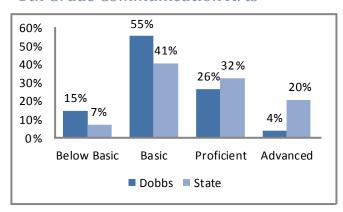
4th Grade Communication Arts



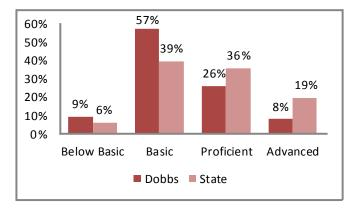
4th Grade Mathematics



5th Grade Communication Arts

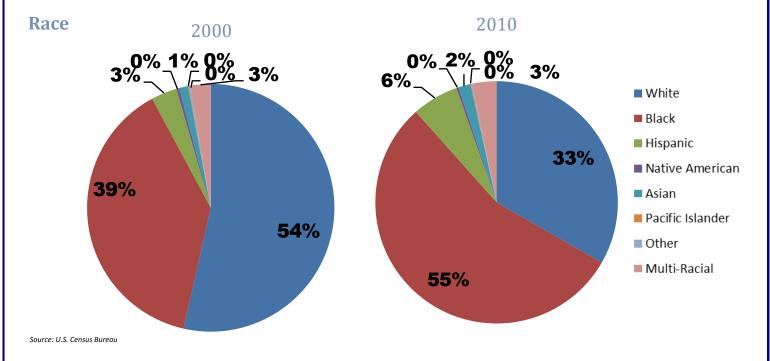


5th Grade Mathematics

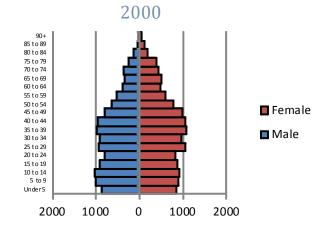


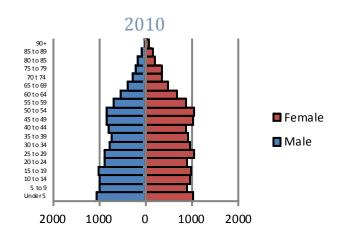
Source: Missouri Department of Elementary and Secondary Education

Demographics



Age by Sex





Source: U.S. Census Bureau

Family Type with Related Children

| | 2000 | 2010 | % Change |
|-------------------------------|--------|--------|----------|
| Total Population | 24,981 | 26,074 | 4% |
| Total Families | 6,540 | 6,612 | 1% |
| Married Families | 4,377 | 3,569 | -18% |
| With Children Under Age 18 | 2,020 | 1,505 | -25% |
| Single Father Families | 450 | 634 | 41% |
| With Children Under Age 18 | 266 | 380 | 43% |
| Female Single Parent Families | 1,713 | 2,409 | 41% |
| With Children Under Age 18 | 1,208 | 1,693 | 40% |

Source: U.S. Census Bureau

Economy

| | Dobbs | Jackson County |
|--------------------------|----------|-------------------|
| Median Income | \$26,744 | \$46,252 |
| Unemployment Rate | 11.1% | 8.8% |

Source: U.S. Census

Poverty

| | Dobbs | Jackson County |
|------|-------|----------------|
| 2000 | 8.4% | 11.9% |
| 2010 | 16.7% | 15.7% |

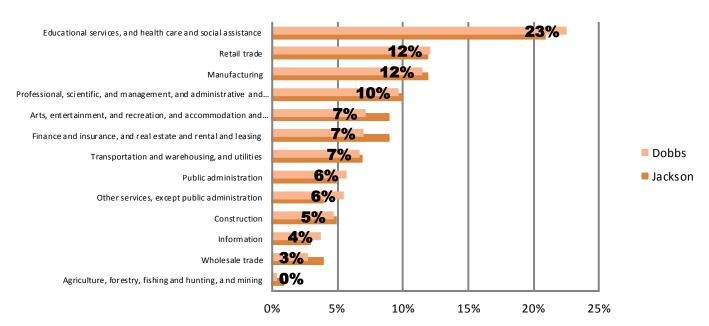
U.S. Census Bureau, 2010 ACS 5 Year Estimates

| 2010 Poverty Thresholds, Selected Family Types | | | |
|--|--------------------|----|--------|
| Cinala Individual | Under 65 | \$ | 11,344 |
| Single Individual | 65 years and Older | \$ | 10,458 |
| | One Child | \$ | 15,030 |
| Single Parent | Two Children | \$ | 17,568 |
| | No Children | \$ | 14,602 |
| | One Child | \$ | 17,552 |
| Two Adults | Two Children | \$ | 22,113 |
| | Three Children | \$ | 26,023 |

Note: The United States determines the official poverty rate using poverty thresholds that are issued each year by the Census Bureau. The thresholds represent the annual amount of cash income minimally required to support families of various sizes. A family is counted as poor if its pretax money income is below its poverty threshold. Money income does not include noncash benefits such as public housing, Medicaid, employer-provided health insurance and food stamps.

Source: National Poverty Center

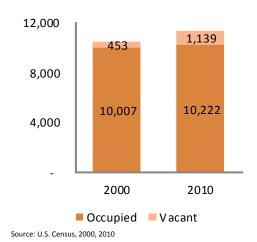
Employment by Industry



U.S. Census Bureau, 2010 ACS 5 Year Estimates

Housing

Vacant Houses

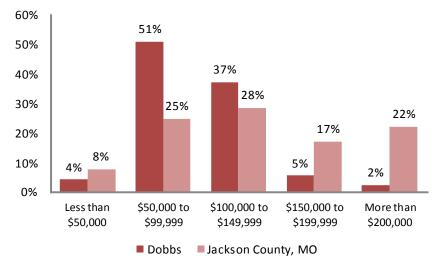


Vacancy Rate

| | 2000 | 2010 |
|-----------------------|------|-------|
| Dobbs | 4.3% | 10.0% |
| Jackson County | 7.6% | 12.0% |

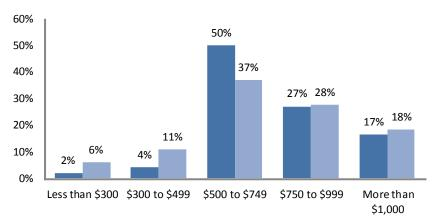
Source: U.S. Census, 2000, 2010

Home Values



Source: U.S. Census, 2010 ACS 5 Year Estimates

Gross Rent



■ Dobbs ■ Jackson County, MO

■ Dobbs ■ Jackson Coun

| Housing Characteristics | 2000 to 2010 Change |
|---|---------------------------|
| Housing Units | 9% |
| Tenure Owner Renter | -7% 21% |
| Units Moved into Previous Five Years | -21% |
| Age of Housing Stock | 2010 Percent |
| Less than 5 Years | 1% |
| Less than 10 Years | 2% |
| Less than 20 Years | 6% |
| Less than 30 Years | 15% |
| Less than 40 Years | 34% |
| More than 50 Years | 66% |

Source: U.S. Census, 2010 ACS 5 Year Estimates

Source: U.S. Census, 2010 ACS 5 Year Estimates

Community Resources

Parks

| | | Acres |
|--------------------------------|----------------------------------|----------|
| BANNISTER PARK | 9800 James A. Reed Road | 13.67 |
| CLARK-KETTERMAN ATHLETIC FIELD | E. 107th St. & Skiles Ave. | 35.51 |
| DARTER, JERRY, PARK | E. 105th St. & Hillcrest Road | 24.11 |
| EWING PARK | E. 107th St. & Ewing Ave. | 0.28 |
| FRENCH TRACT | Bannister Road (95th St. | 12.65 |
| REED, JAMES A., PARK | E. 89th St. & James A. Reed Road | 12.13 |
| SCHUMACHER PARK | 6201 E. 93rd St. | 1.30 |
| SWOPE, THOMAS H., PARK | Swope Parkway & Meyer Boulevard | 1,805.00 |
| SYCAMORE PARK | E. 108th St. & Sycamore Ave. | 8.60 |
| WHITE OAK PARK | E. 89th St. & Crescent Ave. | 24.67 |
| WOODGATE PARK | E. 97th St. & Elm Ave. | 6.35 |

Source: City of Kansas City Dept. of Parks and Recreation

Food Pantry

| COMMUNITY ASSISTANCE COUNCIL | 10901 Blue Ridge | Kansas City | МО |
|--|-------------------------|-------------|----|
| ISLAMIC SOCIETY OF GREATER KANSAS CITY | 8501 E. 99th Street | Kansas City | МО |
| SAINT REGIS FOOD PANTRY | 8941 James A. Reed Road | Kansas City | МО |

Source: United Way of Greater Kansas City

Community Center

| Hillcrest | 10401 Hillcrest Road | Kansas City | МО |
|-----------|----------------------|-------------|----|
|-----------|----------------------|-------------|----|

Source: City of Kansas City Dept. of Parks and Recreation

Nursing Home

| BLUE RIDGE NURSING HOME | 7505 EAST 87TH ST | KANSAS CITY | МО |
|-------------------------|------------------------|-------------|----|
| JEANNE JUGAN CENTER | 8745 JAMES A REED ROAD | KANSAS CITY | МО |

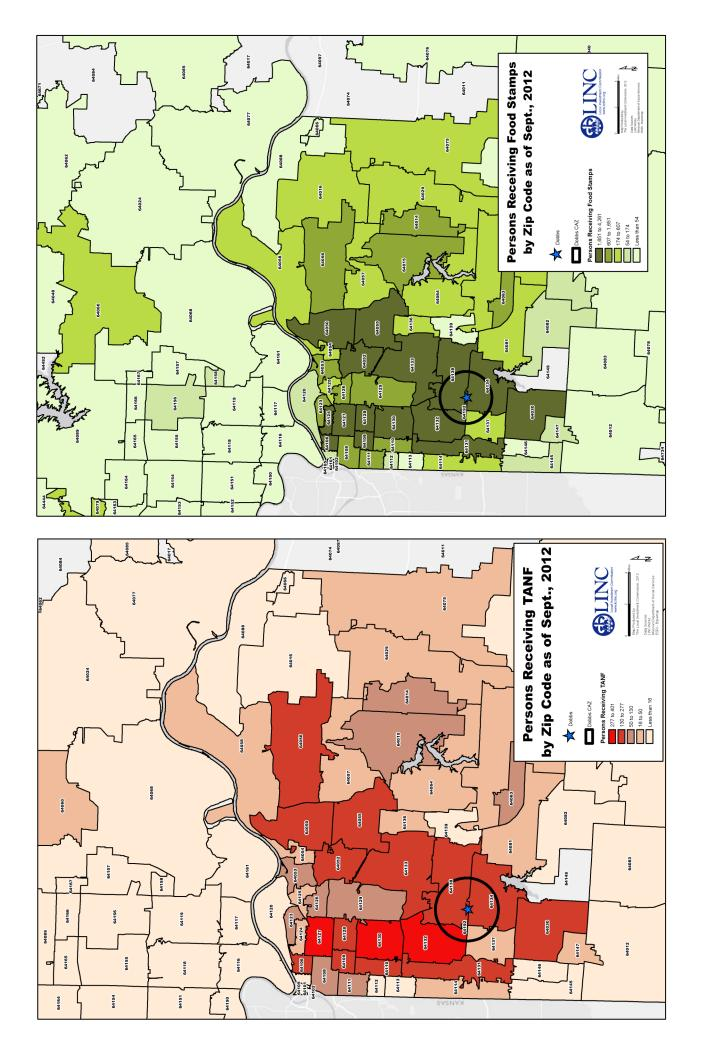
Source: Missouri Department of Health and Senior Services

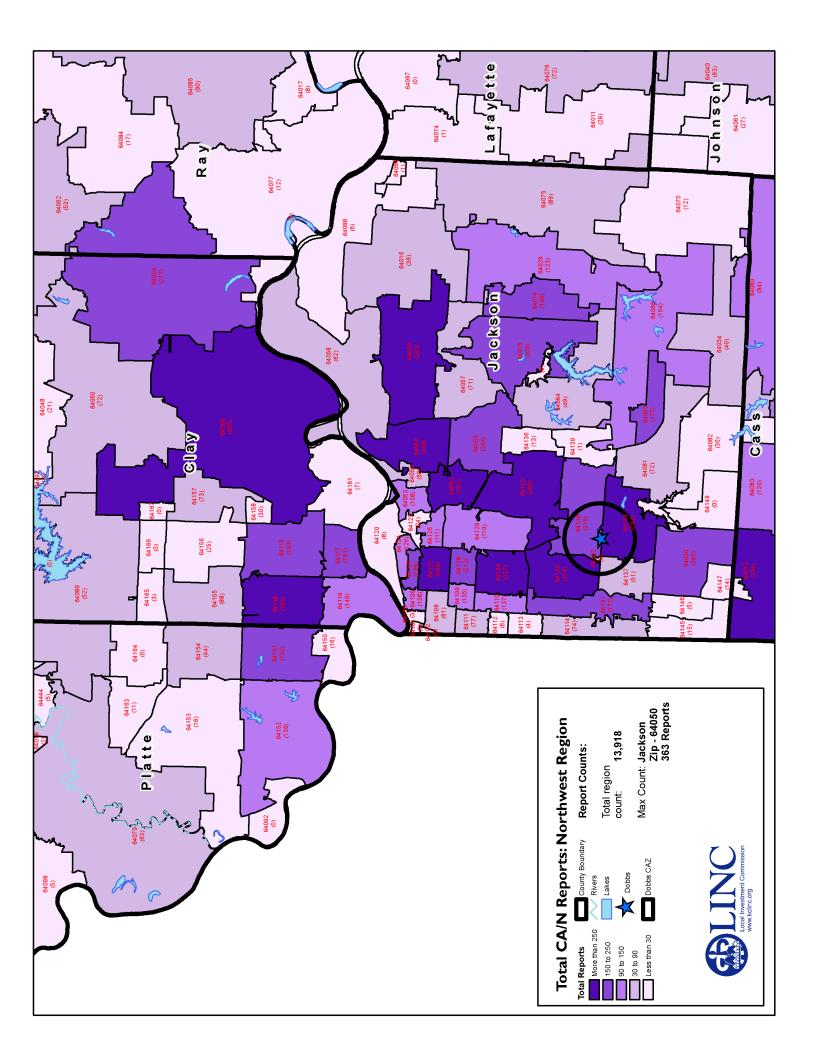
Community Resources


Churches

| Cituicies | | | |
|-----------------------------------|-------------------------|-------------|----|
| Arborknoll Assembly | 9701 James A Reed Rd | Kansas City | МО |
| Arborknoll Gospel Assembly Church | 9633 James A. Reed Rd. | Kansas City | МО |
| Bannister Road Baptist Church | 7503 E Bannister Rd | Kansas City | МО |
| Besonia Baptist Church | 9910 E Bannister Rd | Kansas City | МО |
| Blue Ridge Baptist Temple | 10306 Blue Ridge Blvd | Kansas City | МО |
| Blue Ridge Bible Church | 8524 Blue Ridge Blvd | Raytown | МО |
| Blue Ridge Church Of Christ | 9603 Blue Ridge Blvd | Kansas City | МО |
| Bread Of Life East Church | 7223 E. Bannister Rd. | Kansas City | МО |
| Broadview Christian Church | 9101 Blue Ridge Blvd | Kansas City | МО |
| Canaan Worship Center | 5333 E. Bannister Rd. | Kansas City | МО |
| Calvary Assembly Of God Church | 9320 Elm Ave | Kansas City | МО |
| Christian Life Church | 7005 E 102nd St | Kansas City | МО |
| Christian Tabernacle | 7217 E 87th St | Kansas City | МО |
| Church Of God Seventh Day | 9207 Old Santa Fe Rd | Kansas City | МО |
| Church Of The Nazarene | 10508 Hillcrest Rd | Kansas City | МО |
| Community Church Of The Frsqr | 9301 E 87th St | Raytown | МО |
| Community of Christ | 9801 Blue Ridge Blvd. | Kansas City | МО |
| Concord Fortress Of Hope | 7710 E 102nd St | Kansas City | МО |
| Covenant Reformed Church | 9511 Lane Ave | Kansas City | МО |
| Crosspoint Community Church | 10508 Hillcrest Rd. | Kansas City | МО |
| Faith Presbyterian Church | 8301 James A Reed Rd | Raytown | МО |
| Genesis Missionary Bapt Church | 7705 E 87th St | Raytown | МО |
| Greater Bethel Missionary Baptist | 9201 Eastern Ave | Kansas City | МО |
| Greater Works CME Church | 7424 E 107th St | Kansas City | МО |
| Jehovah's Witnesses | 10000 James A. Reed Rd. | Kansas City | МО |
| Jehovah's Witnesses | 8105 E. 92nd Ter. | Kansas City | МО |
| Journey Foursquare Church | 9301 E. 87th St. | Raytown | МО |
| Lane Avenue Baptist Church | 9003 E 87th St | Raytown | МО |
| Light of Light Christian | 7223 E. Bannister Rd. | Kansas City | МО |
| Loma Vista Assembly Of God | 9200 Blue Ridge Blvd | Kansas City | МО |
| Loma Vista Baptist Church | 8622 Blue Ridge Blvd | Raytown | МО |
| Malachi Missionary Bapt Church | 8511 Oldham Rd | Kansas City | МО |
| New Birth Baptist Church | 9201 E Bannister Rd | Kansas City | МО |
| New Vision Christian Church | 9101 Blue Ridge Blvd. | Kansas City | МО |
| Peace Lutheran Church | 8240 Blue Ridge Blvd | Raytown | МО |
| Refreshing Water Worship Ctr | 8218 E Bannister Rd | Kansas City | МО |
| Ruskin Heights Lutheran Church | 10801 Ruskin Way | Kansas City | МО |
| South Kansas City Baptist Chr | 10200 James A Reed Rd | Kansas City | МО |
| St John Francis Rigis Church | 8941 James A Reed Rd | Kansas City | МО |
| St Luke's United Methodist Chr | 9420 James A Reed Rd | Kansas City | МО |
| St Paul's Nazarene Church | 8500 E 80th Ter | Kansas City | МО |
| St Peter's Full Gospel Baptist | 7223 E Bannister Rd | Kansas City | МО |
| There Is Hope Fellowship Ctr | 10801 Ruskin Way | Kansas City | МО |
| Victory Baptist Church | 9601 Blue Ridge Blvd | Kansas City | МО |
| Source: Yellow Pages | | | |

Source: Yellow Pages







Data Resources



| Site Data Book developed By: Local Investment Commission (LINC) 2013 |
|---|
| All maps, photographs, and tables were developed and/or are property of LINC, unless otherwise noted, and must be cited for external use. |
| For more information on LINC, please visit: www.kclinc.org |