# Burke Caring Communities Data Book March 2013

A review and analysis of the community surrounding the Caring Communities site located at Burke Elementary School in Kansas City, Mo.





# Introduction

## **About Caring Communities**

Caring Communities was developed by the Local Investment Commission (LINC) to fulfill the role once played by the courthouse square: a place where the community gathers together, shares ideas, and holds neighborhood events. The growth of Caring Communities reflects increasing national interest in creating "community schools."

The LINC Caring Communities effort, which began in 1992, has grown to 80 sites in seven school districts in Kansas City and Jackson County, MO. LINC's school district partners include Kansas City, Independence, Fort Osage, North Kansas City, Hickman Mills, Grandview and Center. Other partners include charter schools, local government, state agencies, and community organizations.

## What is a Community School?

A community school is both a place and a set of partnerships between the school and other community stakeholders which leads to improved student learning, stronger families and healthier communities. Community schools are open to everyone—all day, including evenings and weekends. Communitybased organizations or public institutions often work as lead agencies in community schools, helping to mobilize community assets and support students success.

**Coalition for Community Schools** www.communityschools.org

## **About This Book**

The Dobbs Caring Communities Data Book is intended to provide useful information for decisionmakers of the Dobbs community — parents, neighbors, site council members, staff and the general public. We hope the facts, figures and resources contained in this book will help these decisionmakers to better understand their neighborhoods and identify needs and opportunities for better coordination of services. We hope this book will help build on the success of Caring Communities and help it thrive in the future.

To request additional copies of this book, or to suggest improvements for future editions of this book, contact the Burke Caring Communities Site Coordinator. The book is also available to download for free at **www.kclinc.org/dobbs** 



Burke Caring Communities Established 2007

Casey Conklin, Site Coordinator 11115 Bennington, Kansas City, O 64134 (816) 316-8334 cconklin@kclinc.org

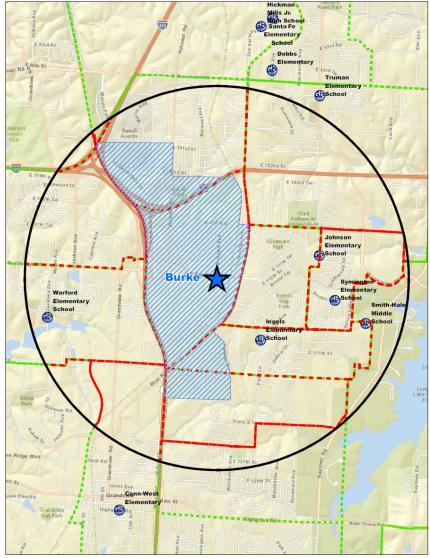
# **Community Analysis Zone (CAZ)**

The Community Analysis Zone (CAZ) for the Burke community was established using Burke Elementary as a reference point and includes the area within a twomile radius of the school (the black circle in the map at right). The school catchment area is displayed by the white and blue striped area.

The CAZ overlaps the school boundaries (blue shaded area) and allows for analysis of data about residents, neighborhoods and services within the community served by the Caring Communities site.

For the purpose of this book the boundaries of the Burke CAZ and the "Burke community" are the same, and the terms "CAZ" and "community" are used interchangeably.

Data for the site book was obtained from a number of resources including but not limited to the City of Kansas City, Mo.; U.S. Census Bureau; Jackson County, Mo.;



Missouri Department of Elementary and Secondary Education; Missouri Department of Health and Senior Services; United Way of Greater Kansas City; Missouri Department of Social Services; University of Missouri-Kansas City Center for Economic Information; and University of Michigan National Poverty Center.

Community data was analyzed by census tract (red boundaries) within the CAZ. Census tracts are small, relatively permanent statistical subdivisions of a county delineated by local participants as part of the U.S. Census Bureau's Participant Statistical Areas Program. The U.S. Census Bureau delineated census tracts in situations where no local participant existed or where local or tribal governments declined to participate. Census tracts generally have between 1,500 and 8,000 people, with an optimum size of 4,000 people. (Source: U.S. Census Bureau).

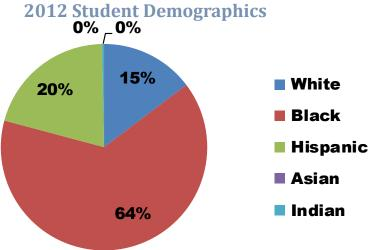
# **Education**

#### **Burke Elementary**

Total 2012 Enrollment: 378

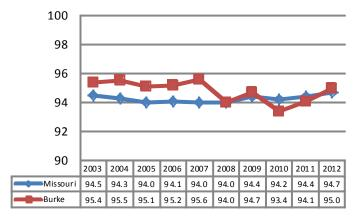
#### Mrs. Deborah Fortner, Principal

1115 Bennington Ave., Kansas City, MO 64134 (816) 316-7550 deborahf@hickmanmills.org

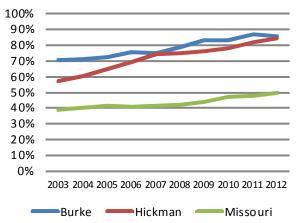


Source: Missouri Department of Elementary and Secondary Education

#### 2012 Student Attendance Rate

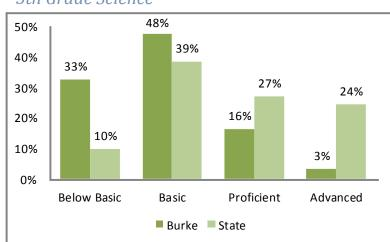


## **Free/Reduced Lunch**



Source: Missouri Department of Elementary and Secondary Education

## 2012 Missouri Assessment Program (MAP)



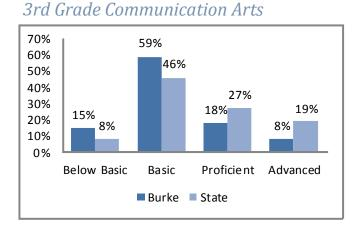
5th Grade Science

Source: Missouri Department of Elementary and Secondary Education

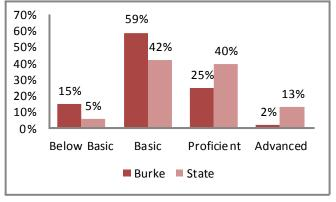
Source: Missouri Department of Secondary an d Elementary Education

# **Education**

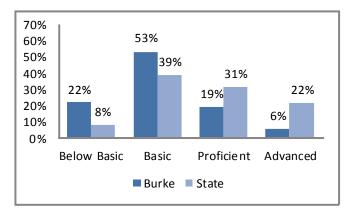
## 2012 Missouri Assessment Program (MAP), continued



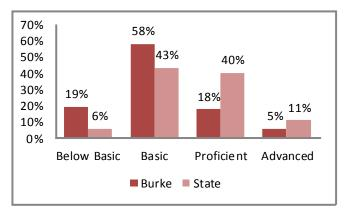
#### **3rd Grade Mathematics**



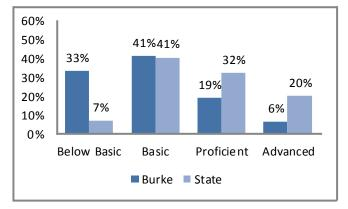
#### 4th Grade Communication Arts



## 4th Grade Mathematics

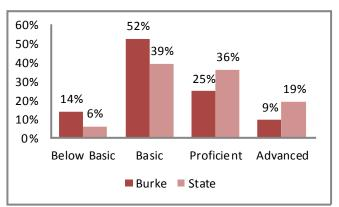


# 5th Grade Communication Arts

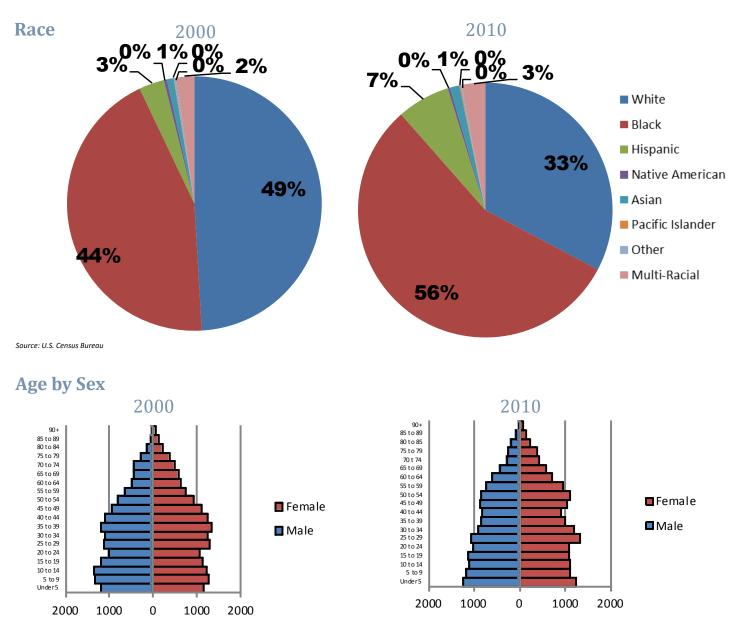


Source: Missouri Department of Elementary and Secondary Education

## 5th Grade Mathematics



# **Demographics**



Source: U.S. Census Bureau

## Family Type with Related Children

	2000	2010	% Change
Total Population	31,106	29,360	-6%
Total Families	8,081	7,221	-11%
Married Families	5,240	3,791	-28%
With Children Under Age 18	2,465	1,633	-34%
Single Father Families	582	671	15%
With Children Under Age 18	370	407	10%
Female Single Parent Families	2,259	2,759	22%
With Children Under Age 18	1,669	2,005	20%

Source: U.S. Census Bureau

# **Economy**

	Burke	Jackson County
Median Income	\$38,662	\$46,252
Unemployment Rate	10.4%	8.8%

Source: U.S. Census

#### **Poverty**

	Burke	Jackson County
2000	9.8%	11.9%
2010	19.6%	15.7%

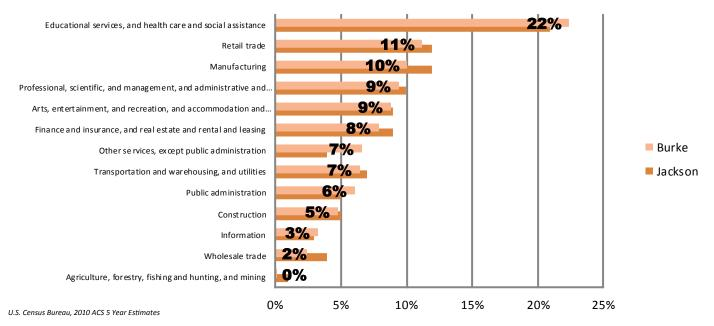
2010 Poverty Thresholds, Selected Family Types			
Single Individual	Under 65	\$	11,344
Single mulvidual	65 years and Older	\$	10,458
	One Child	\$	15,030
Single Parent	Two Children	\$	17,568
	No Children	\$	14,602
	One Child	\$	17,552
Two Adults	Two Children	Ş	22,113
	Three Children	Ş	26,023

U.S. Census Bureau, 2010 ACS 5 Year Estimates

Note: The United States determines the official poverty rate using poverty thresholds that are issued each year by the Census Bureau. The thresholds represent the annual amount of cash income minimally required to support families of various sizes. A family is counted as poor if its pretax money income is below its poverty threshold. Money income does not include noncash benefits such as public housing, Medicaid, employer-provided health insurance and food stamps.

Source: National Poverty Center

## **Employment by Industry**

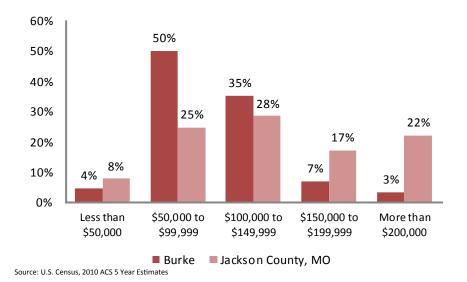


# Housing

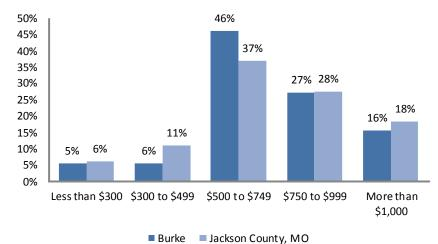
#### Vacant Houses



# **Home Values**



**Gross Rent** 



#### **Vacancy Rate**

	2000	2010
Burke	4.6%	11.1%
Jackson County	7.6%	12.0%

Source: U.S. Census, 2000, 2010

Housing Characteristics	2000 to 2010 Change
Housing Units	2%
Tenure Owner Renter	-20% 23%
Units Moved into Previous Five Years	-22%
Age of Housing Stock	2010 Percent
Less than 5 Years	1%
Less than 10 Years	3%
Less than 20 Years	10%
Less than 30 Years	19%
Less than 40 Years	39%
More than 50 Years	61%

Source: U.S. Census, 2010 ACS 5 Year Estimates

Source: U.S. Census, 2010 ACS 5 Year Estimates

# **Community Resources**

#### **Parks**

	Acres
9800 James A. Reed Road	13.67
E. 107th St. & Skiles Ave.	35.51
E. 105th St. & Hillcrest Road	24.11
E. 107th St. & Ewing Ave.	0.28
Bannister Road (95th St.	12.65
E. 118th St. & Bristol Ave.	5.70
E. 112th Terr. & Sycamore Ave.	10.65
7101 Longview Road	21.54
E. 114th St. & Ruskin Way	5.13
4141 E. 100th Terr.	6.30
E. 108th St. & Sycamore Ave.	8.60
E. 115th St. & Cleveland Ave.	4.29
E. 114th St. & Cleveland Ave.	3.37
	<ul> <li>E. 107th St. &amp; Skiles Ave.</li> <li>E. 105th St. &amp; Hillcrest Road</li> <li>E. 107th St. &amp; Ewing Ave.</li> <li>Bannister Road (95th St.</li> <li>E. 118th St. &amp; Bristol Ave.</li> <li>E. 112th Terr. &amp; Sycamore Ave.</li> <li>7101 Longview Road</li> <li>E. 114th St. &amp; Ruskin Way</li> <li>4141 E. 100th Terr.</li> <li>E. 108th St. &amp; Sycamore Ave.</li> <li>E. 115th St. &amp; Cleveland Ave.</li> </ul>

Source: City of Kansas City Dept. of Parks and Recreation

#### **Food Pantry**

COMMUNITY ASSISTANCE COUNCIL	10901 Blue Ridge	Kansas City	MO
GRANDVIEW CHURCH OF CHRIST	12500 Grandview Road	Grandview	МО
ISLAMIC SOCIETY OF GREATER KANSAS CITY	8501 E. 99th Street	Kansas City	МО
NEW LIFE IN CHRIST - HELPING HANDS FOOD PANTRY	12401 Byars Rd.	Grandview	МО
SAINT CATHERINE OF SIENA	4101 E 105th Terrace	Kansas City	МО
SECOND MISSIONARY BAPTIST CHURCH	5111 Harry Truman Drive	Grandview	MO

Source: United Way of Greater Kansas City

#### **Community Center**

Hillcrest 10401 Hillcrest Road Kansas City MO
---

Source: City of Kansas City Dept. of Parks and Recreation

#### **Health Center**

Crittenton Center Hospital	10918 Elm Av	Kansas City	MO
ReDiscover Mental Health	6801 E 117th St	Kansas City	MO

Source: Missouri Department of Health and Senior Services

#### **Community Center**

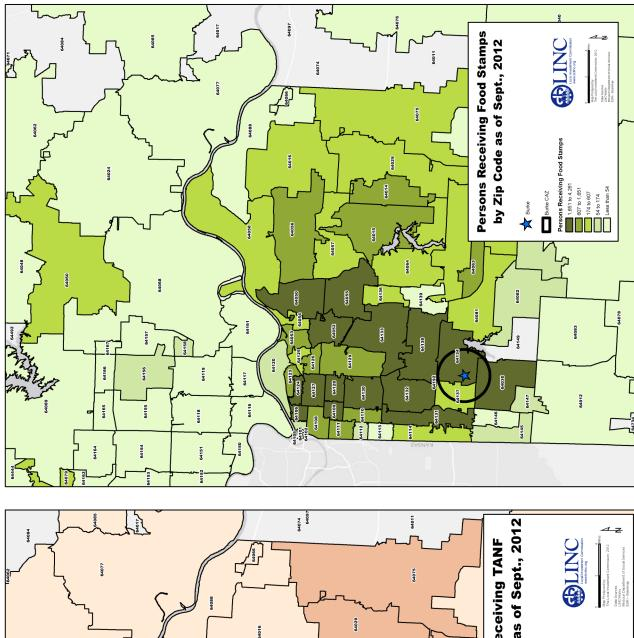
#### LIFE CARE CENTER OF GRANDVIEW 6301 EAST 125TH STREET GRANDVIEW MO

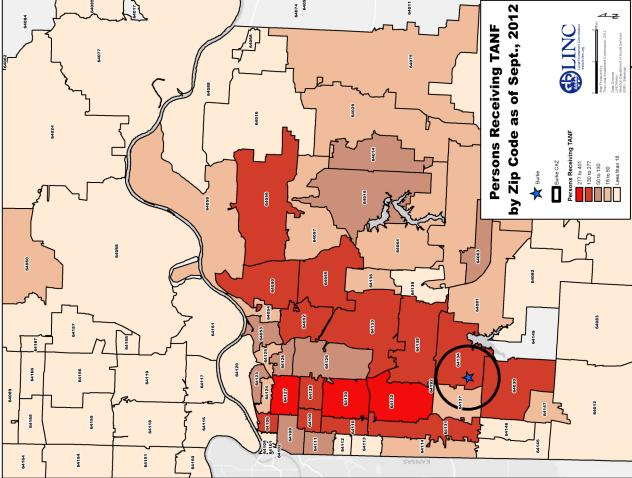
Source: Missouri Department of Health and Senior Services

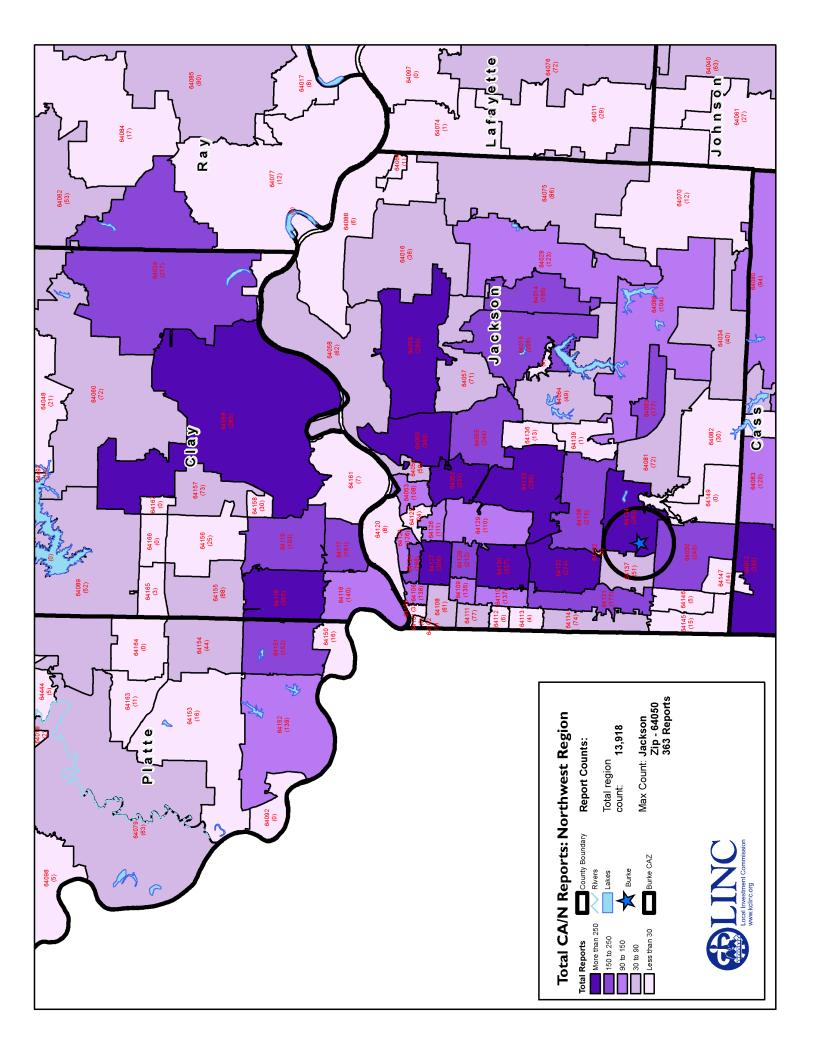
# **Community Resources**

# Churches

11712 Blue Ridge Blvd 10306 Blue Ridge Blvd 9603 Blue Ridge Blvd	Kansas City Kansas City	MO MO
-		MO
9603 Blue Ridge Blvd		
	Kansas City	MO
8607 Longview Rd	Kansas City	MO
7005 E 102nd St	Kansas City	MO
10508 Hillcrest Rd	Kansas City	MO
9801 Blue Ridge Blvd.	Kansas City	MO
12600 Byars Rd.	Grandview	MO
7710 E 102nd St	Kansas City	MO
10508 Hillcrest Rd.	Kansas City	MO
10827 Grandview Rd	Kansas City	MO
12222 Blue Ridge Ext	Grandview	MO
11000 Ruskin Way	Kansas City	MO
11230 Bristol Ter	Kansas City	MO
12400 Grandview Rd	Grandview	MO
12500 Grandview Rd	Grandview	MO
7424 E 107th St	Kansas City	MO
11424 Grandview Rd	Kansas City	MO
11610 S Us Highway 71	Kansas City	MO
5809 E Red Bridge Rd	Kansas City	MO
10816 Hillcrest Rd.	Kansas City	Мо
3515 E Red Bridge Rd	Kansas City	MO
12404 Blue Ridge Blvd	Grandview	MO
10000 James A. Reed Rd.	Kansas City	MO
7205 Longview Rd	Kansas City	MO
11116 Blue Ridge Blvd	Kansas City	MO
11424 Hickman Mills Dr.	Kansas City	MO
12144 Blue Ridge Ext	Grandview	MO
11030 Booth Ave	Kansas City	MO
12416 Grandview Rd	Grandview	MO
4901 E Red Bridge Rd	Kansas City	MO
10801 Ruskin Way	Kansas City	MO
11000 Ruskin Way	Kansas City	MO
5111 Harry S Truman Dr	Grandview	MO
10200 James A Reed Rd	Kansas City	MO
4101 E 105th Ter	Kansas City	MO
8001 Longview Rd	Kansas City	MO
6809 Longview Rd	Kansas City	MO
4500 E Red Bridge Rd	Kansas City	MO
10801 Ruskin Way	Kansas City	MO
10816 Hillcrest Rd	, Kansas City	MO
11922 Food Ln	, Grandview	MO
5600 E 112th Ter.	Kansas City	MO
9601 Blue Ridge Blvd	, Kansas City	MO
	9801 Blue Ridge Blvd. 12600 Byars Rd. 7710 E 102nd St 10508 Hillcrest Rd. 10827 Grandview Rd 12222 Blue Ridge Ext 11000 Ruskin Way 11230 Bristol Ter 12400 Grandview Rd 12500 Grandview Rd 7424 E 107th St 11424 Grandview Rd 11610 S Us Highway 71 5809 E Red Bridge Rd 10816 Hillcrest Rd. 3515 E Red Bridge Blvd 10000 James A. Reed Rd. 7205 Longview Rd 11116 Blue Ridge Blvd 11116 Blue Ridge Blvd 11116 Blue Ridge Ext 11030 Booth Ave 12444 Blue Ridge Ext 11030 Booth Ave 12416 Grandview Rd 4901 E Red Bridge Rd 10801 Ruskin Way 11000 Ruskin Way 5111 Harry S Truman Dr 10200 James A Reed Rd 4101 E 105th Ter 8001 Longview Rd 4500 E Red Bridge Rd 10801 Ruskin Way 10801 Ruskin Way 10801 Longview Rd 4500 E Red Bridge Rd 10801 Ruskin Way 10816 Hillcrest Rd 11922 Food Ln	9801 Blue Ridge Blvd.Kansas City12600 Byars Rd.Grandview7710 E 102nd StKansas City10508 Hillcrest Rd.Kansas City10827 Grandview RdKansas City12222 Blue Ridge ExtGrandview11000 Ruskin WayKansas City1230 Bristol TerKansas City12400 Grandview RdGrandview7424 E 107th StKansas City11424 Grandview RdKansas City11610 S Us Highway 71Kansas City10816 Hillcrest Rd.Kansas City12404 Blue Ridge BlvdGrandview10000 James A. Reed Rd.Kansas City1116 Blue Ridge BlvdKansas City11126 Blue Ridge ExtGrandview10000 James A. Reed Rd.Kansas City11116 Blue Ridge BlvdKansas City12444 Blue Ridge BlvdKansas City11116 Blue Ridge ExtGrandview1000 Ruskin WayKansas City112416 Grandview RdGrandview1000 Ruskin WayKansas City11000 Ruskin WayKansas City11000 Ruskin WayKansas City11000 Ruskin WayKansas City11000 Ruskin WayKansas City11100 Ruskin WayKansas City1111 Harry S Truman DrGran







THIS PAGE INTENTIONALLY LEFT BLANK.

# **Data Resources**

City of Kansas City, Mo. Jackson County, Mo. Kansas City Free Health Clinic Kansas City Parks and Recreation Department Kansas City Public Schools Mid-America Regional Council Missouri Department of Elementary and Secondary Education **Missouri Department of Social Services** Missouri Department of Health and Human Services United States Census Bureau United States Department of Housing and Urban Development United States Department of Labor United Way of Greater Kansas City University of Missouri-Kansas City Center for Economic Information University of Michigan National Poverty Center

Site Data Book developed By: Local Investment Commission (LINC) 2013

All maps, photographs, and tables were developed and/or are property of LINC, unless otherwise noted, and must be cited for external use.

> For more information on LINC, please visit: www.kclinc.org