Martin City Caring Communities

Data Book March 2013

A review and analysis of the community surrounding the Caring Communities site located at Martin City K-8 in Kansas City, Mo.





Introduction

About Caring Communities

Caring Communities was developed by the Local Investment Commission (LINC) to fulfill the role once played by the courthouse square: a place where the community gathers together, shares ideas, and holds neighborhood events. The growth of Caring Communities reflects increasing national interest in creating "community schools."

The LINC Caring Communities effort, which began in 1992, has grown to 80 sites in seven school districts in Kansas City and Jackson County, MO. LINC's school district partners include Kansas City, Independence, Fort Osage, North Kansas City, Hickman Mills, Grandview and Center. Other partners include charter schools, local government, state agencies, and community organizations.

What is a Community School?

A community school is both a place and a set of partnerships between the school and other community stakeholders which leads to improved student learning, stronger families and healthier communities. Community schools are open to everyone—all day, including evenings and weekends. Communitybased organizations or public institutions often work as lead agencies in community schools, helping to mobilize community assets and support students success.

Coalition for Community Schools www.communityschools.org

About This Book

The Martin City Caring Communities Data Book is intended to provide useful information for decision -makers of the Martin City community — parents, neighbors, site council members, staff and the general public. We hope the facts, figures and resources contained in this book will help these decision-makers to better understand their neighborhoods and identify needs and opportunities for better coordination of services. We hope this book will help build on the success of Caring Communities and help it thrive in the future.

To request additional copies of this book, or to suggest improvements for future editions of this book, contact the Martin City Caring Communities Site Coordinator. The book is also available to download for free at **www.kclinc.org/martincity**



Martin City Caring Communities Established 2007

David Wallace, Site Coordinator 201 E. 133rd St., Kansas City, MO 64145 (816) 316-5795 dwallace@kclinc.org

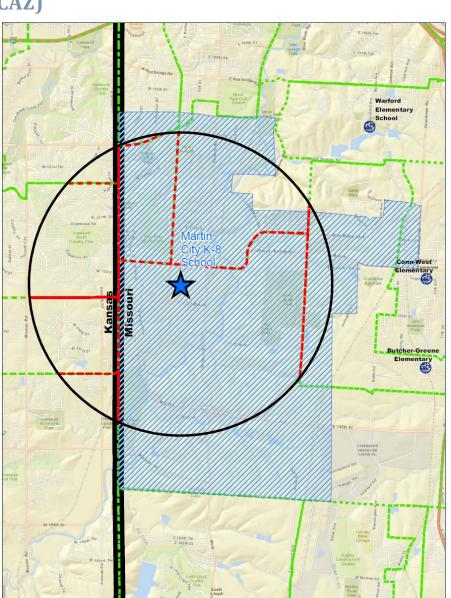
Community Analysis Zone (CAZ)

The Community Analysis Zone (CAZ) for the Martin City community was established using Martin City K-8 as a reference point and includes the area within a two-mile radius of the school (the black circle in the map at right). The school catchment area is represented by the blue and white striped area.

The CAZ overlaps the school boundaries (blue shaded area) and allows for analysis of data about residents, neighborhoods and services within the community served by the Caring Communities site.

For the purpose of this book the boundaries of the Martin City CAZ and the "Martin City community" are the same, and the terms "CAZ" and "community" are used interchangeably.

Data for the site book was obtained from a number of resources including



but not limited to the City of Grandview, Mo.; City of Kansa City, MO; U.S. Census Bureau; Jackson County, Mo.; Missouri Department of Elementary and Secondary Education; Missouri Department of Health and Senior Services; United Way of Greater Kansas City; Missouri Department of Social Services; University of Missouri-Kansas City Center for Economic Information; and University of Michigan National Poverty Center.

Community data was analyzed by census tract (red boundaries) within the CAZ. Census tracts are small, relatively permanent statistical subdivisions of a county delineated by local participants as part of the U.S. Census Bureau's Participant Statistical Areas Program. The U.S. Census Bureau delineated census tracts in situations where no local participant existed or where local or tribal governments declined to participate. Census tracts generally have between 1,500 and 8,000 people, with an optimum size of 4,000 people. (Source: U.S. Census Bureau.)

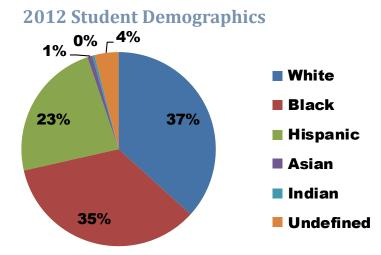
Education

Martin City K-8

Total 2012 Enrollment: 715

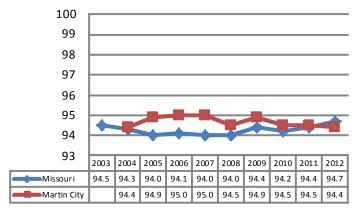
Mr. Johnny Dodge, Principal

201 E. 133rd St., Kansas City, MO 64145 (816) 316-5700 johnny.dodge@csd4.k12.mo.us



Source: Missouri Department of Elementary and Secondary Education

2012 Student Attendance Rate



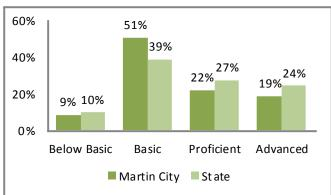
Free/Reduced Lunch



Source: Missouri Department of Elementary and Secondary Education

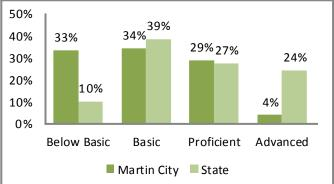
Source: Missouri Department of Secondary an d Elementary Education

2012 Missouri Assessment Program (MAP)



5th Grade Science

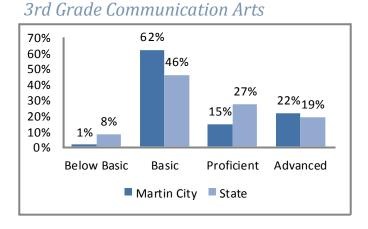
8th Grade Science



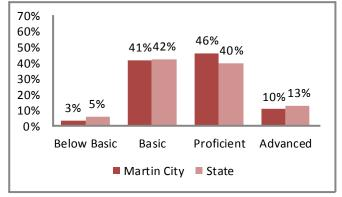
Source: Missouri Department of Elementary and Secondary Education

Education

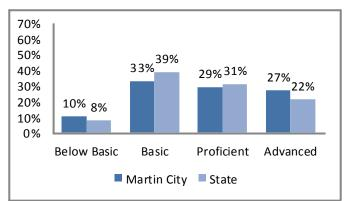
2012 Missouri Assessment Program (MAP), continued



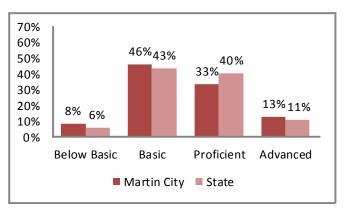
3rd Grade Mathematics



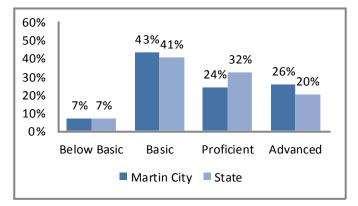
4th Grade Communication Arts



4th Grade Mathematics

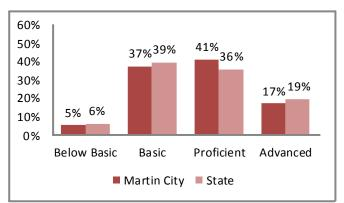


5th Grade Communication Arts



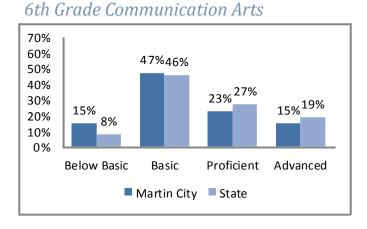
Source: Missouri Department of Elementary and Secondary Education

5th Grade Mathematics

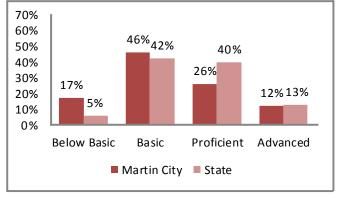


Education

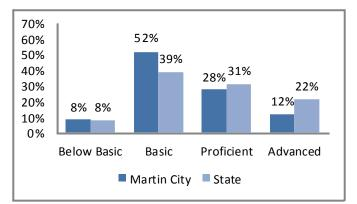
2012 Missouri Assessment Program (MAP), continued



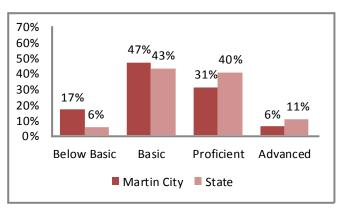
6th Grade Mathematics



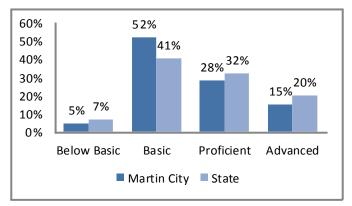
7th Grade Communication Arts



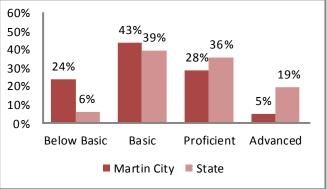
7th Grade Mathematics



8th Grade Communication Arts



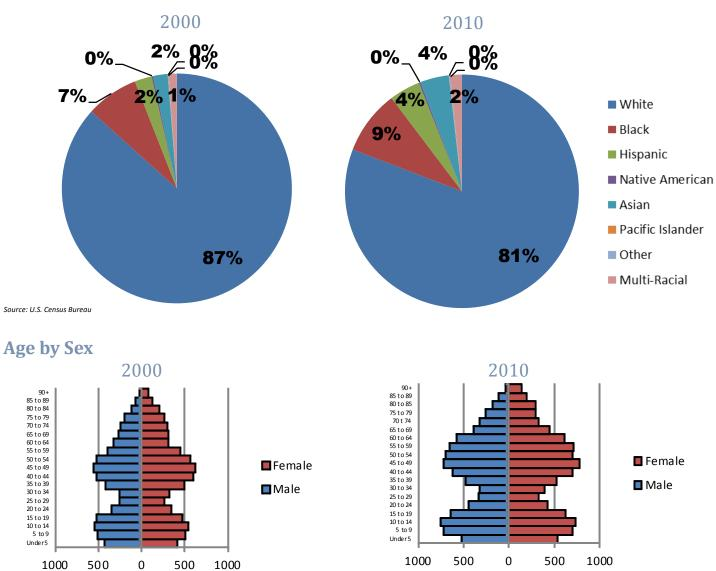
8th Grade Mathematics



Source: Missouri Department of Elementary and Secondary Education

Demographics

Race



Source: U.S. Census Bureau

Family Type with Related Children

	2000	2010	% Change
Total Population	13,729	18,257	33%
Total Families	3,800	4,914	29%
Married Families	3,247	4,202	29%
With Children Under Age 18	1,408	1,910	36%
Single Male Households	100	178	78%
With Children Under Age 18	53	96	81%
Single Female Households	453	535	18%
With Children Under Age 18	322	368	14%

Source: U.S. Census Bureau

Economy

	Martin City	Jackson County
Median Income	\$81,794	\$46,252
Unemployment Rate	5.4%	8.8%

Source: U.S. Census

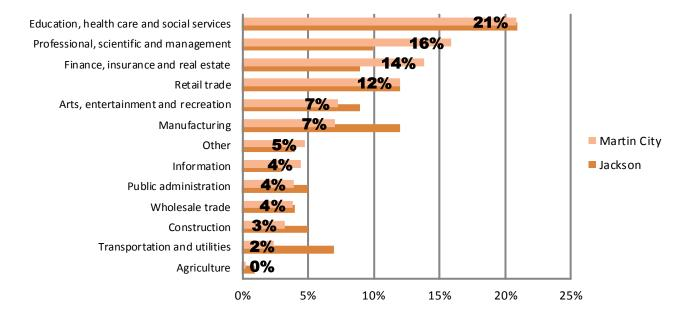
Poverty

Poverty			2010 Poverty Inresnoids, Selected Family Types			mily Types
			Single Individual	Under 65	\$	11,344
	Martin City	Jackson County	Single Individual	65 years and Older	Ş	10,458
				One Child	\$	15,030
2000	4.1%	11.9%	Single Parent	Two Children	\$	17,568
2000				No Children	\$	14,602
2010	6.4%	15.7%	Two Adults	One Child	\$	17,552
2020	0.170	2011 /0		Two Children	Ş	22,113
U.S. Census Bureau, 2010 ACS 5 \	'ear Estimates			Three Children	s	26,023

Note: The United States determines the official poverty rate using poverty thresholds that are issued each year by the Census Bureau. The thresholds represent the annual amount of cash income minimally required to support families of various sizes. A family is counted as poor if its pretax money income is below its poverty threshold. Money income does not include noncash benefits such as public housing, Medicaid, employer-provided health insurance and food stamps.

Source: National Poverty Center

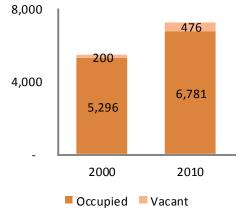
Employment by Industry



U.S. Census Bureau, 2010 ACS 5 Year Estimates

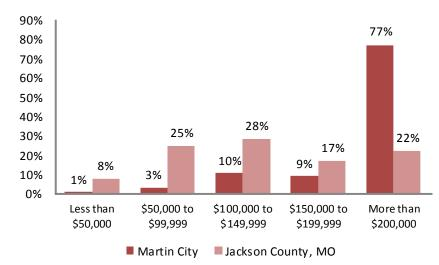
Housing

Vacant Houses



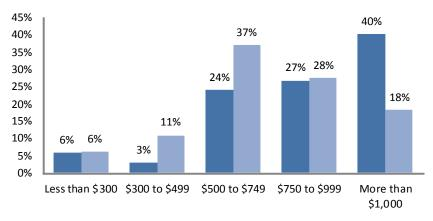
Source: U.S. Census, 2000, 2010

Home Values



Source: U.S. Census, 2010 ACS 5 Year Estimates

Gross Rent



Jackson County, MO

Martin City

Vacancy Rate

	2000	2010
Martin City	3.6%	6.6%
Jackson County	7.6%	12.0%

Source: U.S. Census, 2000, 2010

Housing Characteristics Housing Units	2000 to 2010 Change 32%
Tenure	050/
Owner	35%
Renter	6%
Units Moved into	15%
Previous Five Years	
Age of	2010
Housing Stock	Percent
Less than 5 Years	5%
Less than 10 Years	19%
Less than 20 Years	39%
Less than 30 Years	63%
Less than 40 Years	81%
More than 50 Years	19%

Source: U.S. Census, 2010 ACS 5 Year Estimates

Source: U.S. Census, 2010 ACS 5 Year Estimates

Community Resources

Parks

		Acres
KLAPMEYER PARK	W. 126th St. & State Line Rd., Kansas City, MO	13.50
MIGLIAZZO, CARL, PARK	Minor Dr. & Pennsylvania Ave., Kansas City, MO	12.40
SANTA FE TRACE PARK	Martha Truman Rd. & Holmes Rd., Kansas City, MO	23.86
SMITH, JERRY PARK	E. 135th St. & Prospect Ave., Kansas City, MO	360.00
BLUE RIVER PARKWAY	Multiple Entrances	2,400
Gezer Park	133 and Mission, Leawood, KS	

Source: Grandview Department of Parks and Recreation, Jackson County Department of Parks and Recreation; Leawood, KS Department of Parks and Recreation

Churches

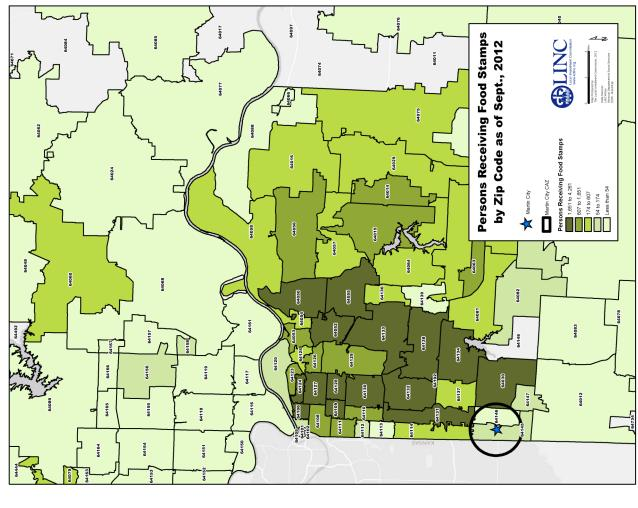
12251 Charlotte St.	Kansas City	MO
940 W Santa Fe Trl	Kansas City	MO
13025 Wornall Rd	Kansas City	MO
E 135th St & Charlotte St	Kansas City	MO
12708 Prospect Ave	Kansas City	MO
12001 Wornall Rd	Kansas City	MO
12001 Wornall Rd	Kansas City	MO
13120 Locust St	Kansas City	MO
520 E 132nd St	Kansas City	MO
926 Saint Andrews Dr	Kansas City	MO
12301 State Line Rd	Kansas City	MO
11822 Holmes Rd	Kansas City	MO
12701 E Blue Ridge Blvd	Kansas City	MO
	940 W Santa Fe Trl 13025 Wornall Rd E 135th St & Charlotte St 12708 Prospect Ave 12001 Wornall Rd 12001 Wornall Rd 13120 Locust St 520 E 132nd St 926 Saint Andrews Dr 12301 State Line Rd 11822 Holmes Rd	940 W Santa Fe TrlKansas City13025 Wornall RdKansas CityE 135th St & Charlotte StKansas City12708 Prospect AveKansas City12001 Wornall RdKansas City12001 Wornall RdKansas City13120 Locust StKansas City520 E 132nd StKansas City926 Saint Andrews DrKansas City12301 State Line RdKansas City11822 Holmes RdKansas City

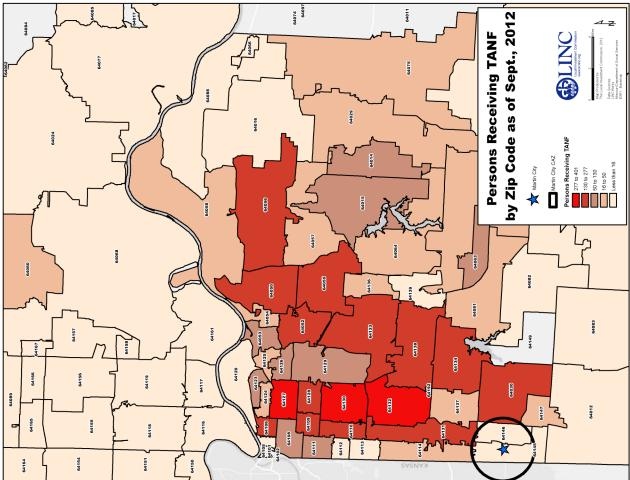
Source: Yellowpages

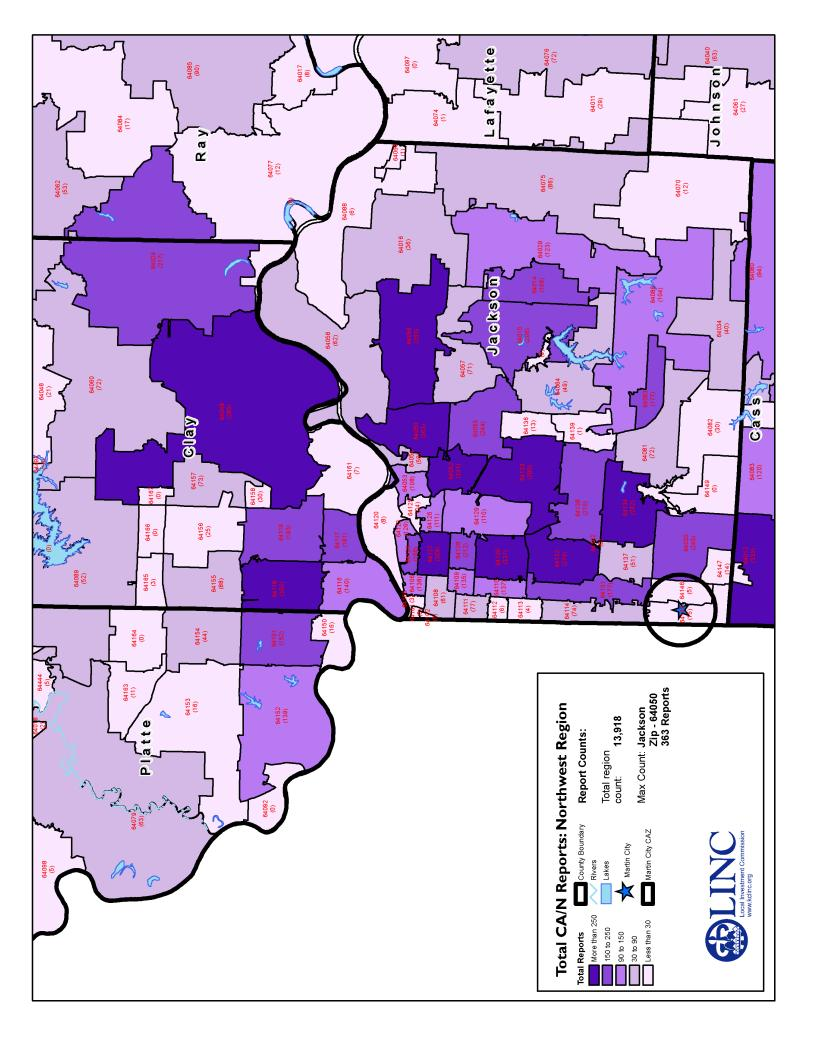
Nursing Homes

CORNER BROOK PLACE	12942 WORNALL ROAD	KANSAS CITY	MO
TIMBERLAKE CARE CENTER	12110 HOLMES ROAD	KANSAS CITY	MO
VILLA VENTURA ASSISTED LIVING FACILITY	12100 WORNALL ROAD	KANSAS CITY	MO

Source: Missouri Department of Health and Senior Services







THIS PAGE INTENTIONALLY LEFT BLANK.

Data Resources

City of Grandview, Mo.
Jackson County, Mo.
Kansas City Free Health Clinic
Kansas City Parks and Recreation Department
Kansas City Public Schools
Mid-America Regional Council
Missouri Department of Elementary and Secondary Education
Missouri Department of Social Services
Missouri Department of Health and Human Services
United States Census Bureau
United States Department of Housing and Urban Development
United States Department of Labor
United Way of Greater Kansas City
University of Missouri-Kansas City Center for Economic Information
University of Michigan National Poverty Center

Site Data Book developed By: Local Investment Commission (LINC) 2013

All maps, photographs, and tables were developed and/or are property of LINC, unless otherwise noted, and must be cited for external use.

> For more information on LINC, please visit: www.kclinc.org