# Boone Caring Communities Data Book April 2013

A review and analysis of the community surrounding the Caring Communities site located at Boone Elementary School in Kansas City, Mo.





## Introduction

#### **About Caring Communities**

Caring Communities was developed by the Local Investment Commission (LINC) to fulfill the role once played by the courthouse square: a place where the community gathers together, shares ideas, and holds neighborhood events. The growth of Caring Communities reflects increasing national interest in creating "community schools."

The LINC Caring Communities effort, which began in 1992, has grown to 80 sites in seven school districts in Kansas City and Jackson County, MO. LINC's school district partners include Kansas City, Independence, Fort Osage, North Kansas City, Hickman Mills, Grandview and Center. Other partners include charter schools, local government, state agencies, and community organizations.

#### What is a Community School?

A community school is both a place and a set of partnerships between the school and other community stakeholders which leads to improved student learning, stronger families and healthier communities. Community schools are open to everyone—all day, including evenings and weekends. Community-based organizations or public institutions often work as lead agencies in community schools, helping to mobilize community assets and support students success.

**Coalition for Community Schools** www.communityschools.org

#### **About This Book**

The Boone Caring Communities Data Book is intended to provide useful information for decision-makers of the Boone community — parents, neighbors, site council members, staff and the general public. We hope the facts, figures and resources contained in this book will help these decision-makers to better understand their neighborhoods and identify needs and opportunities for better coordination of services. We hope this book will help build on the success of Caring Communities and help it thrive in the future.

To request additional copies of this book, or to suggest improvements for future editions of this book, contact the Boone Caring Communities Site Coordinator. The book is also available to download for free at www.kclinc.org/boone

**Boone Caring Communities Established 2007** 

#### Community Analysis Zone (CAZ)

The Community Analysis Zone (CAZ) for the Boone community was established using Boone Elementary as a reference point and includes the area within a two-mile radius of the school (the black circle in the map at right). The school catchment area is represented by the blue and white striped area.

The CAZ overlaps the school boundaries (blue shaded area) and allows for analysis of data about residents, neighborhoods and services within the community served by the Caring Communities site.

For the purpose of this book the boundaries of the Boone CAZ and the "Boone community" are the same, and the terms "CAZ" and "community" are used interchangeably.

Data for the site book was obtained from a number of resources

Elementary chool

including but not limited to the City of Kansa City, MO; U.S. Census Bureau; Jackson County, Mo.; Missouri Department of Elementary and Secondary Education; Missouri Department of Health and Senior Services; United Way of Greater Kansas City; Missouri Department of Social Services; University of Missouri-Kansas City Center for Economic Information; and University of Michigan National Poverty Center.

Community data was analyzed by census tract (red boundaries) within the CAZ. Census tracts are small, relatively permanent statistical subdivisions of a county delineated by local participants as part of the U.S. Census Bureau's Participant Statistical Areas Program. The U.S. Census Bureau delineated census tracts in situations where no local participant existed or where local or tribal governments declined to participate. Census tracts generally have between 1,500 and 8,000 people, with an optimum size of 4,000 people. (Source: U.S. Census Bureau).

# **Education**

#### **Boone Elementary**

Total 2012 Enrollment: 220

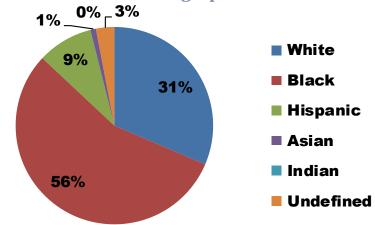
Dr. Sheryl L. Cochran, Principal

8817 Wornall, Kansas City, MO 64114

(816) 349-3613

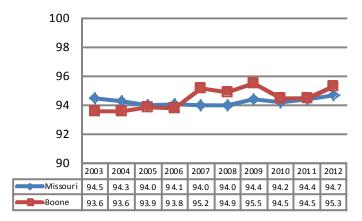
scochran@center.k12.mo.us

#### **2012 Student Demographics**



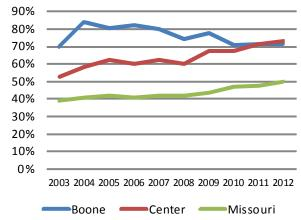
Source: Missouri Department of Elementary and Secondary Education

#### 2012 Student Attendance Rate



Source: Missouri Department of Elementary and Secondary Education

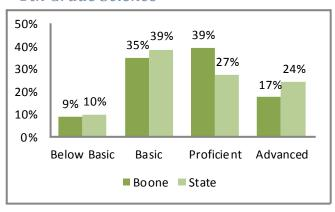
#### Free/Reduced Lunch



Source: Missouri Department of Secondary and Elementary Education

#### 2012 Missouri Assessment Program (MAP)

#### 5th Grade Science

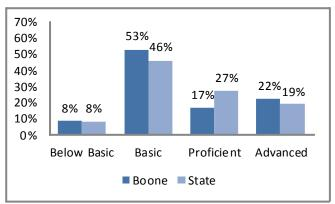


Source: Missouri Department of Elementary and Secondary Education

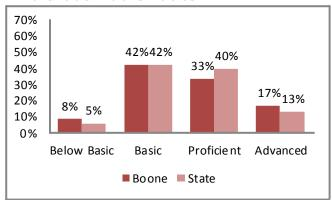
# **Education**

#### 2012 Missouri Assessment Program (MAP), continued

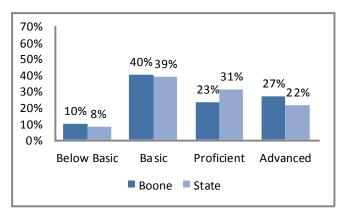
#### 3rd Grade Communication Arts



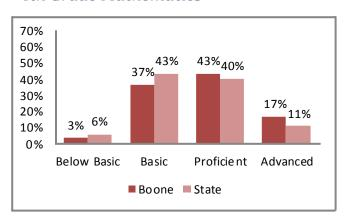
3rd Grade Mathematics



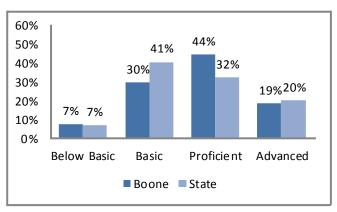
4th Grade Communication Arts



4th Grade Mathematics

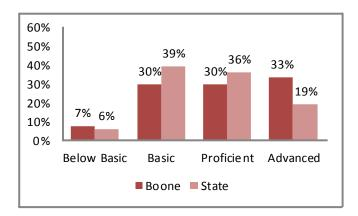


5th Grade Communication Arts

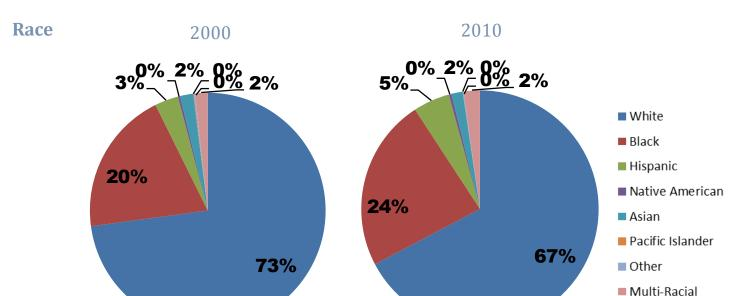


Source: Missouri Department of Elementary and Secondary Education

#### 5th Grade Mathematics

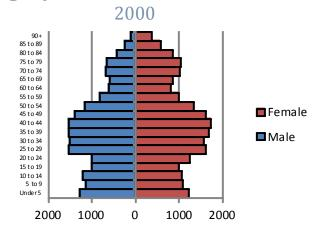


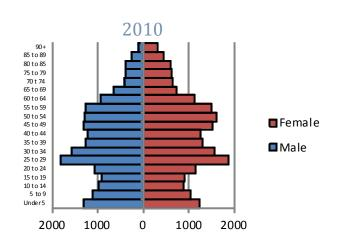
# **Demographics**



Source: U.S. Census Bureau

#### Age by Sex





Source: U.S. Census Bureau

#### **Family Type with Related Children**

	2000	2010	% Change
<b>Total Population</b>	40,193	38,588	-4%
<b>Total Families</b>	10,105	9,380	-7%
<b>Married Families</b>	7,175	6,289	-12%
With Children Under Age 18	2,773	2,440	-12%
<b>Single Father Families</b>	609	704	16%
With Children Under Age 18	313	380	21%
Female Single Parent Families	2,321	2,387	3%
With Children Under Age 18	1,504	1,498	0%

Source: U.S. Census Bureau

# **Economy**

	Boone	Jackson County
<b>Median Income</b>	\$57,194	\$46,252
<b>Unemployment Rate</b>	7.4%	8.8%

Source: U.S. Census

#### **Poverty**

	Boone	Jackson County
2000	7.3%	11.9%
2010	11.5%	15.7%

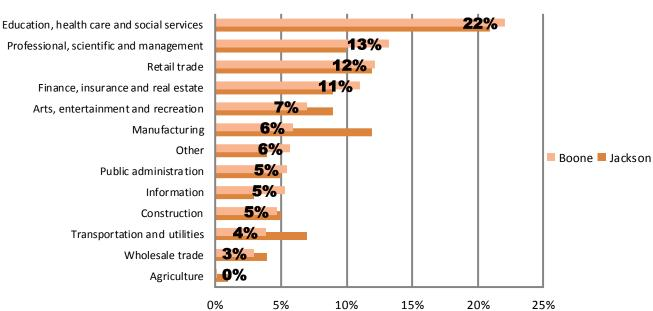
U.S. Census Bureau, 2010 ACS 5 Year Estimates

2010 Poverty Thresholds, Selected Family Types				
Single Individual	Under 65	\$	11,344	
Single Individual	65 years and Older	\$	10,458	
	One Child	\$	15,030	
Single Parent	Two Children	\$	17,568	
	No Children	\$	14,602	
	One Child	\$	17,552	
Two Adults	Two Children	\$	22,113	
	Three Children	\$	26,023	

Note: The United States determines the official poverty rate using poverty thresholds that are issued each year by the Census Bureau. The thresholds represent the annual amount of cash income minimally required to support families of various sizes. A family is counted as poor if its pretax money income is below its poverty threshold. Money income does not include noncash benefits such as public housing, Medicaid, employer-provided health insurance and food stamps.

Source: National Poverty Center

#### **Employment by Industry**



U.S. Census Bureau, 2010 ACS 5 Year Estimates

# **Housing**

#### **Vacant Houses**

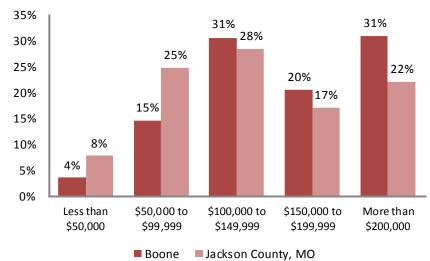


#### **Vacancy Rate**

	2000	2010
Boone	6.1%	9.9%
Jackson County	7.6%	12.0%

Source: U.S. Census, 2000, 2010

#### **Home Values**



Source: U.S. Census, 2010 ACS 5 Year Estimates

#### 2000 to **Housing** 2010 **Characteristics** Change **Housing Units** 1% Tenure **Owner** -5% Renter 0% Units Moved into -10% **Previous Five Years** Age of 2010 **Housing Stock** Percent Less than 5 Years 1% Less than 10 Years 2% Less than 20 Years 6% Less than 30 Years 13%

25%

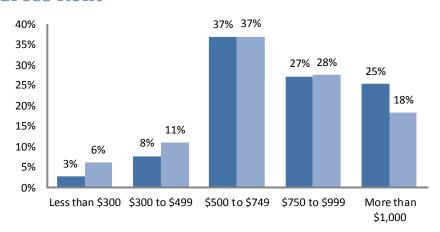
75%

Source: U.S. Census, 2010 ACS 5 Year Estimates

Less than 40 Years

More than 50 Years

#### **Gross Rent**



■ Boone ■ Jackson County, MO

Source: U.S. Census, 2010 ACS 5 Year Estimates

# **Community Resources**

#### **Parks**

				Acres
LEGACY EAST PARK	E. 91st St. & Brooklyn Ave.	Kansas City	МО	12.70
LEGACY WEST PARK	E. 94th St. & Troost Ave.	Kansas City	МО	15.10
MARLBOROUGH PARK	E. 83rd St. & Park Ave.	Kansas City	МО	18.01
SOUTH OAK PARK	E. 83rd St. & Oak St.	Kansas City	МО	19.47
SUNNYSIDE PARK	W. 83rd St. & Summit St.	Kansas City	МО	21.25
TOWER PARK	Holmes Road & E. 76th St.	Kansas City	МО	18.64
BLUE RIVER PARKWAY	Multiple Entrances	Kansas City	МО	2,400
MEADOW LAKE PARK	n/a	Prarie Village	KS	
WELTNER PARK	Weltner Park	Prarie Village	KS	

Source: Kansas City, MO Department of Parks and Recreation, Jackson County Department of Parks and Recreation; Prairie Village, KS Department of Parks and Recreation

#### **Food Pantries**

CHRIST THE KING CHURCH	8510 Wornall Road	Kansas City	МО
COLONIAL PRESBYTERIAN CHURCH	9500 Wornall Road	Kansas City	МО
HOLMESWOOD BAPTIST CHURCH	9700 Holmes Road	Kansas City	МО
SAINT ELIZABETH CHURCH	2 East 75th Street	Kansas City	МО

Source: United Way of Greater Kansas City

#### **Thrift Stores**

GOODWILL OF WESTERN MO & EASTERN KS - KANSAS CITY THRIFT	8929 Wornall Rd	Kansas City	МО
HABITAT FOR HUMANITY RESTORE - WALDO	303 W. 79th St.	Kansas City	МО

Source: United Way of Greater Kansas City

#### **Health Centers**

Kindred Hospital Kansas City - Vencor Hospital	8701 Troost Ave Kansas City	МО
--	-----------------------------	----

Source: Missouri Department of Health and Senior Services

## **Nursing Homes**

ARMOUR OAKS SENIOR LIVING COMMUNITY	8100 WORNALL ROAD	KANSAS CITY	МО
HOLMESDALE HEALTHCARE & REHABILITATION CENTER	8033 HOLMES	KANSAS CITY	МО
KINGSWOOD	10000 WORNALL ROAD	KANSAS CITY	МО
HOPE CARE CENTER	115 EAST 83RD ST	KANSAS CITY	МО

Source: Missouri Department of Health and Senior Services

# **Community Resources**

#### **Churches**

diarenes			
All Saints Episcopal Church	9201 Wornall Rd	Kansas City	МО
Antioch Baptist Church	7735 Main St	Kansas City	МО
Armour Heights Baptist Church	7900 Jarboe St	Kansas City	МО
Assembly Of God Southside Ctr	8800 Summit St.	Kansas City	МО
Beth Shalom Congregation	9400 Wornall Rd	Kansas City	МО
Broadway United Methodist	7416 Walnut St.	Kansas City	МО
Broadway United Methodist	406 W 74th St	Kansas City	МО
Calvary Lutheran Church	7500 Oak St	Kansas City	МО
Cathedral Of Praise Faith	1101 E 85th St	Kansas City	МО
Central Spanish SDA Church	8929 Holmes Rd	Kansas City	МО
Christ The King Church	425 W 85th St	Kansas City	МО
Christ The King Church	8500 Wornall Rd	Kansas City	МО
Christ The King Church	8510 Wornall Rd	Kansas City	МО
Church of Jesus Christ of Lds	8144 Holmes Rd.	Kansas City	МО
Church Of Jesus Christ Of Lds	8144 Holmes Rd	Kansas City	МО
Church Of The Abundant Life	604 W 89th Ter	Kansas City	МО
Colonial Presbyterian Church	9500 Wornall Rd	Kansas City	МО
County Club Con-Jehovah's	901 E 89th St.	Kansas City	МО
Crossroads Church	7971 Main	Kansas City	МО
Evangel Spritual Temple	8448 Flora Ave.	Kansas City	МО
First Bible Presbyterian Chr	8614 Wornall Rd	Kansas City	МО
Holmeswood Baptist Church	9700 Holmes Rd	Kansas City	МО
Holy Martyrs Church	7801 Paseo Blvd	Kansas City	МО
Jehovah's Witnesses	7816 Paseo Blvd	Kansas City	МО
Kingswood Senior Living Cmnty	10000 Wornall Rd	Kansas City	МО
Kingswood United Methodist	9950 Wornall Rd	Kansas City	МО
LDS Missionaries	8533 Holmes Rd	Kansas City	МО
Love & Hope Chr-Jesus Christ	7943 Paseo Blvd	Kansas City	МО
Marlborough United Methodist	8216 Paseo Blvd	Kansas City	МО
New City Church	8711 Wornall Rd.	Kansas City	МО
New Zion Missionary Baptist	8129 Paseo Blvd	Kansas City	МО
Redemption Ministries	8120 Holmes Rd	Kansas City	МО
Santa Fe Hills Baptist Church	8711 Wornall Rd	Kansas City	МО
South-Broadland Presbyterian	7850 Holmes Rd	Kansas City	МО
Southside Christian Center Assembly	8800 Summit St.	Kansas City	МО
St Elizabeth Church	2 E 75th St	Kansas City	МО
St James Anglican Church	8107 Holmes Rd	Kansas City	МО
Summit View Church-Nazarene	801 W 97th St	Kansas City	МО
Sunrise Christian Assembly	1112 E 77th St	Kansas City	МО
Travelers Rest Missionary Baptist	7530 Troost Ave	Kansas City	МО
United Believers Community Chr	7546 Troost Ave	Kansas City	МО
Vedanta Society Of Kansas City	8701 Ward Pkwy	Kansas City	МО

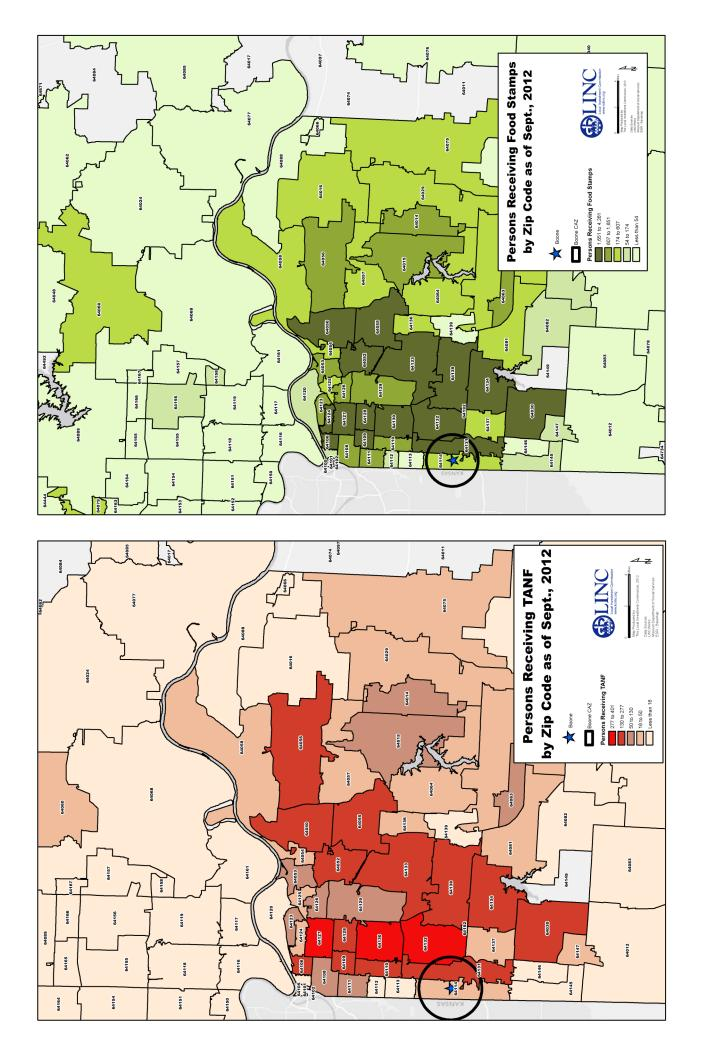
Source: Yellowpages

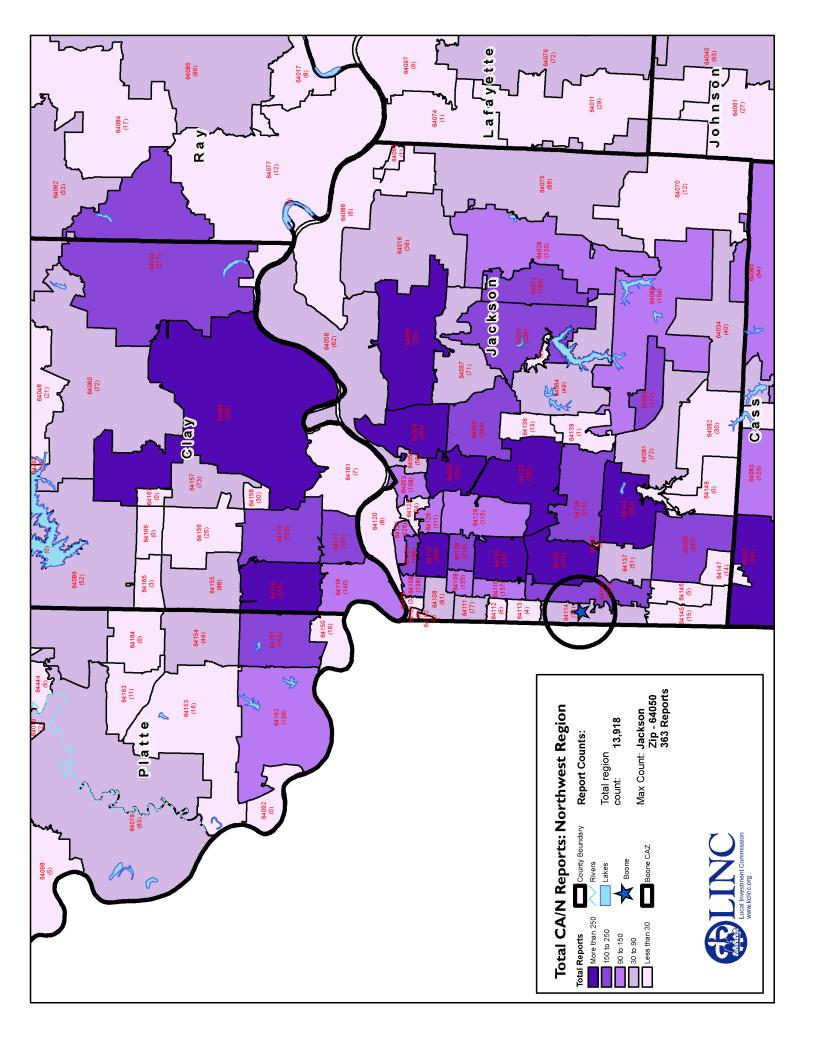
# **Community Resources**

## **Churches (continued)**

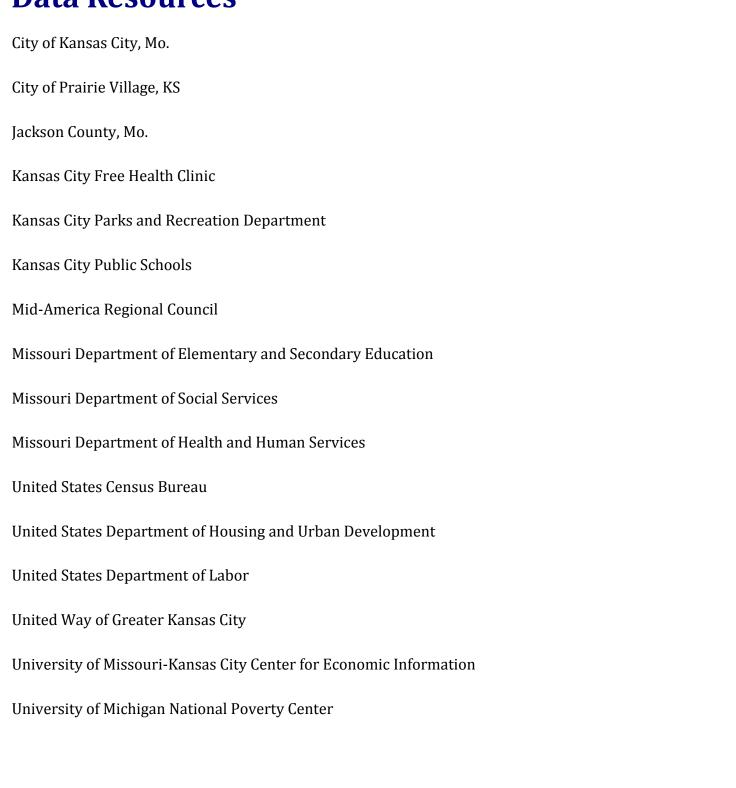
Ward Parkway Presbyterian Chr	7406 Ward Pkwy	Kansas City	МО
Willow Creek Friends Church	9700 Wornall Rd	Kansas City	МО
Youth Activities Director	9400 Wornall Rd	Kansas City	МО

Source: Yellowpages





# **Data Resources**



Site Data Book developed By:  Local Investment Commission (LINC)  2013
All maps, photographs, and tables were developed and/or are property of LINC, unless otherwise noted, and must be cited for external use.
For more information on LINC, please visit: www.kclinc.org